CITY of LA GRANDE **City Council Regular Session** Wednesday, February 7, 2024

Council Chambers La Grande City Hall 1000 Adams Avenue

AGENDA

The meeting will be available for viewing via the City's scheduled Charter Communications channel 180 that will begin at 6:00 p.m. on February 7, 2024, on the EO Alive website at https://eoa.tv or on the EO Alive.TV Facebook page at https://www.facebook.com/EOAliveTV.

WELCOME to this REGULAR SESSION of the LA GRANDE CITY COUNCIL 1.

- a. Call to Order
- b. Pledge of Allegiance
- Roll Call C.

2. AGENDA APPROVAL

CONSENT AGENDA 3.

The Consent Agenda includes routine items of business which may be approved by one Motion of the Council. Any Councilor so desiring may by request remove one or more items from the Consent Agenda for Individual consideration under the Unfinished or New Business portion of the Agenda.

[Bell]

[Rajkovich]

- a. Consider: Approving Regular Session Minutes; January 3, 2024
- Consider: Approving OLCC Liquor License; La Grande Liquor Store and Smoke Shoppe b.
- Consider: Authorizing Mayor to sign Letter for Audit Finding Corrective Plan

PUBLIC COMMENTS 4

Those individuals who wish to address the Council in connection with any item which is printed on tonight's Agenda may do so during the time that item is under discussion by the Council. Individuals wishing to speak to the Council about non-Agenda items may do so during this Public Comments portion of the Agenda. Please print your name and address on the Public Comments Sign-in Sheet, located on the podium. When addressing the Council, speak loudly and clearly into the Podium microphone, and state your name. Persons interested in providing virtual public comments shall contact City Staff at sstockhoff@cityoflagrande.org or by calling the City Recorder at (541) 962-1309 not later than 5:00 pm the day prior to meeting to make arrangements. In the event the Mayor does not announce a time limit for comments, each speaker is asked to confine their comments to three minutes in length, whether the comments are in-person or virtual.

5. PUBLIC HEARINGS

a. Consider: Ordinance; First Reading: Amending Goal 9 Chapter of the La Grande Comprehensive Plan [Boquist]

6. UNFINISHED BUSINESS

NEW BUSINESS 7.

- Consider: Resolution; Approving Increase in Refuse Collection Fees; Waste Pro [Strope] а. Consider: Adopting Retreat Summary and City/District Manager's Top Priorities for Fiscal Year 2024-2025 b. [Strope] [Rock]
- Consider: Appointing Citizens to Arts, Library, and Parks and Recreation Commissions

8. UNION COUNTY COMMISSIONER'S UPDATE

9. STAFF COMMENTS

- **10. CITY MANAGER COMMENTS**
- **11. CITY COUNCIL COMMENTS**

12. ADJOURN TO URBAN RENEWAL AGENCY

Stacey M. Stockhoff **City Recorder**

The City Council is currently scheduled to meet again in a Regular Session on Wednesday, March 6, 2024, at 6:00 p.m. The City Council of the City of La Grande reserves the right to convene an Executive Session for any purpose authorized under ORS 192.660. Persons requiring special accommodations who wish to participate in the City Council Meeting are encouraged to make arrangements prior to the meeting by calling 541-962-1309. The City of La Grande does not discriminate against individuals with disabilities.

CITY of LA GRANDE

COUNCIL ACTION FORM

Council Meeting Date: February 7, 2024

PRESENTER: Robert A. Strope, City Manager

COUNCIL ACTION: CONSIDER CONSENT AGENDA

- 1. <u>MAYOR</u>: Request Staff Report.
- 2. <u>MAYOR</u>: Entertain Motion:

<u>Suggested Motion</u>: I move we accept the Consent Agenda as presented.

<u>Suggested Motion</u>: I move we accept the Consent Agenda as amended.

First Reading: _____ Second Reading: _ Effective Date:

- 3. <u>MAYOR</u>: Invite Council Discussion.
- 4. <u>MAYOR</u>: Ask for the Vote.

<u>EXPLANATION</u>: A Consent Agenda includes routine items of business with limited public interest, which may be approved by one Motion of the Council. Any Councilor may, by request, remove any item of business from the Consent Agenda.

- a. Consider: Approving Regular Session Minutes; January 3, 2024
- b. Consider: Approving OLCC Liquor License; La Grande Liquor Store and Smoke Shoppe
- c. Consider: Authorizing Mayor to sign Letter for Audit Finding Corrective Plan

******	******	*********	******	************
Reviewed By: (Initial) City Manager City Recorder Aquatics Division Building Department ED Department		Human Resources Dept Library Parks Department Planning Department Police Department		COUNCIL ACTION (Office Use Only) Motion Passed Motion Failed; Action Tabled: Vote:
Finance Fire Department		Public Works Department		Resolution Passed Effective Date: Ordinance Adopted

CITY of LA GRANDE

City Council Regular Session

January 3, 2024

Council Chambers La Grande City Hall 1000 Adams Avenue

MINUTES

COUNCILORS PRESENT:

Justin Rock, *Mayor* David Glabe, *Mayor Pro Tem* Nicole Howard, *Councilor* Molly King, *Councilor* Mary Ann Miesner, *Councilor* COUNCILORS ABSENT EXCUSED: Corrine Dutto, Councilor Denise Wheeler, Councilor

STAFF PRESENT

Robert Strope, *City Manager* Stacey Stockhoff, *City Recorder* Keri Quinn, *Assistant to the City Manager* Gary Bell, *Police Chief* Timothy Bishop, *Economic Development Director* Michael Boquist, *Community Development Director* Kyle Carpenter, *Public Works Director* Emmitt Cornford, *Fire Chief* Stu Spence, *Parks and Recreation Director*

CALL TO ORDER/PLEDGE OF ALLEGIANCE/ ROLL CALL/AGENDA APPROVAL

CONSENT AGENDA

- a. <u>Consider</u>: Approving Regular Session Minutes; December 6, 2023
- b. <u>Consider:</u> Transferring Ownership of Surplus Ambulance to Unity

MOTION

VOTE

PUBLIC COMMENTS

Mayor ROCK called to order this Regular Session of the Council at 6:00 p.m. Roll Call was taken and a quorum was determined to be present.

The following Motion was introduced by MIESNER; HOWARD providing the Second:

MOTION: I move that we accept the Consent Agenda as presented.

MSC: 5-0 (Yes: ROCK, GLABE, HOWARD, KING, and MIESNER; No: None)

Will ANDERSON, a resident of La Grande, voiced concerns about the safety of pedestrians at two different intersections and felt something could be done to improve safety in the

> area. The first intersection of concern was on Washington and Sixth Street near Side A Brewing and the Post Office and the second intersection was Second Street and H Avenue. He discussed that he had reached out to Kyle Carpenter and Robert Strope about these intersections and these concerns would be presented at the next Parking, Traffic Safety and Street Maintenance Advisory Commission meeting that was to be held on January 9, 2024.

> Brent CLAPP wanted to inform the Council he was running for Union County Commissioner. He would like to hear concerns from the citizens of Union County and invited everyone to view his website and all social media platforms.

PUBLIC HEARINGS

a. <u>Consider</u>: Resolutions: Annexing 25 Properties in Urban Growth Boundary, File Number 01-ANP-24

STAFF REPORT

Mayor ROCK requested the Staff Report.

Michael BOQUIST, Community Development Director

BOQUIST stated that on October 23, 2023, during a Work Session of the City Council, Staff and the Council discussed potential opportunities for annexing properties within the City's urban growth boundary (UGB) that met the following criteria: (1) where the current or prior property owner(s) have a signed consent to annex agreement, which was recorded in the property deed records of Union County; (2) the property directly benefited from receiving City water and/or sewer services; and, (3) the property was contiguous to the City limits.

BOQUIST noted consideration of annexing UGB property recently became a priority as the City had undertaken a number of long-range planning projects that evaluate future housing, commercial and industrial land needs; and the demands for providing City water, sewer and street infrastructure to underserved areas in our community. Through this effort, Staff had discussed with the Council the requirements of both State law and City code for annexing urban growth boundary properties as they develop.

BOQUIST explained the annexation requirement partially stemmed from Oregon State law and Statewide Planning Goal 14 (OAR 660, Division 14), which outlined the responsibilities for cities to conduct long-range planning efforts and pursue urban growth boundary expansions by: (1) forecasting the City's 20-year growth and land needs; (2) establish or expand the UGB to accommodate the needed land; then, (3) annexing UGB properties and providing urban

> services as they develop. These annexation requirements were implemented through four City ordinances, all of which required annexation at the time of receiving City services:

- Land Development Code Ordinance 3266, Series 2023
- Comprehensive Plan Ordinance 3255, Series 2022
- Sewer Ordinance 3072, Series 2008
- Water Ordinance 3051, Series 2006

BOQUIST noted procedurally, as properties immediately adjacent or contiguous to the City limits were developed, they were annexed into the City and were provided with City services. However, as in many communities, there are many parcels within the UGB that were not immediately adjacent or contiguous to the City limits, which need or desire City services but could not be annexed without forcing the annexation of other UGB properties. In such instances, State law provides a mechanism for cities to support development without annexation, and to provide urban services (water and sewer) in exchange for the property owner(s) signing a consent to annex agreement. All the proposed annexations before the Council fall within this category and at the time the City offered the opportunity for the property owners to sign agreements consenting to future annexation in exchange for receiving City services. These agreements, as required by law, were recorded in the Union County property deed records, they run with the land and are binding on all successors, heirs, etc. (future property owners).

BOQUIST explained at the time of signing a consent to annex agreement, the property owner was advised that by signing the agreement, they understood and agreed that when the City was able to annex their property, the City would move forward with the annexation.

BOQUIST noted the consent to annex agreement, the above State law, and City codes were all discussed during the City Council's October 23, 2023, work session. At the conclusion of the work session, by consensus of the City Council, Staff was directed to bring forward the annexation of all eligible properties within the UGB, with the first phase being those properties meeting the criteria discussed earlier.

BOQUIST stated that the proposed annexations had been grouped into 9 areas. Each area proposed to be annexed would be by a separate City Council Resolution. The purpose for separating the proposed annexations into groups and separate Resolutions was that if the annexation of one property or area was successfully challenged in Court, overturning the annexation of that property or area,

> the entire Resolution would become void. By separating the properties into groups and separate Resolutions, this would ensure that all other annexation Resolutions would remain valid and in effect.

> BOQUIST noted as discussed during the October 23, 2023, work session, there were multiple avenues for annexing properties by Resolution of the City Council. This proposed annexation was pursuant to the criteria provided in Oregon Revised Statutes (ORS) 222.125, which may be approved by Resolution.

> BOQUIST stated that the legal descriptions were completed for each of the proposed Resolutions except for Area 8, but because a map and a listing of each of the properties was included in the Resolution for Area 8, our legal counsel said it was acceptable to sign the paperwork, if approved. Once City Staff received the correct description for Area 8, those pages in the Resolution would be replaced and the paperwork would be finalized.

> In response to MIESNER's question, BOQUIST answered that all of the property owners received letters for the annexation detailing when the January Council Meeting was to take place. Further explaining, the letters were sent mid-December and were sent with a copy of the agreement and map.

> BOQUIST also spoke of sending letters to people who have not been annexed yet. He shared that he would be gathering information for these property owners on details regarding the property tax, water, and sewer rates as well as the annual cost out of pocket today versus after annexation, if they were to call him. These rates would be a good piece of information to have for folks who want to know if this would benefit them. Naturally some properties would see an increase in cost, some would have a decrease due to their assessed values and going from a double water sewer rate to a single rate would save them money.

None.

MIESNER asked if property owners had reached out to his department, to which BOQUIST replied he had only spoken with two of the 24 property owners. One of which understood the process and the other was unhappy and wondering why this was suddenly important for the City to pursue.

Mayor ROCK clarified that the owners had already signed these agreements when they purchased their properties.

PUBLIC TESTIMONY

COUNCIL DISCUSSION

	BOQUIST added some of the frustration came from when the prior owners signed the agreement and the current owner may not have realized there was an agreement to annex when they purchased the property.
	MIESNER asked if this was being explained when buying a house, to which BOQUIST replied it was presented when signing papers but it may not have been fully explained or understood due to the amount of paperwork to sign when purchasing a home, however, this was the purchaser's responsibility to understand what this paperwork was at that time of buying their property.
MOTION	The following Motion was introduced by HOWARD; GLABE providing the Second:
	<u>MOTION</u> : I move that the proposed Resolutions annexing properties within Areas 1 through 9, each be Read by Title Only, Put to a Vote, and Passed.
COUNCIL DISCUSSION	None.
	Upon Mayor ROCK's request, City Recorder STOCKHOFF read the proposed Resolution by Title Only for Area 1.
	A RESOLUTION OF THE CITY COUNCIL OF THE CITY OF LA GRANDE, UNION COUNTY, OREGON, DECLARING CERTAIN TERRITORY ANNEXED TO THE CITY OF LA GRANDE, UNION COUNTY, OREGON; SPECIFICALLY, PROPERTIES LOCATED WITHIN "AREA 1" IN TOWNSHIP 2 SOUTH, RANGE 38 EAST, SECTION 31DD, TAX LOTS 700 AND 1200; AND, ALL OF THE ADJACENT THIRD STREET RIGHT-OF-WAY EXTENDING NORTH FROM LAKE AVENUE; AND, REMOVING SAID PROPERTY FROM THE LA GRANDE RURAL FIRE PROTECTION DISTRICT [4847]
VOTE	MSC: 5-0 (Yes: ROCK, GLABE, HOWARD, KING, and MIESNER; No: None)
	Upon Mayor ROCK's request, City Recorder STOCKHOFF read the proposed Resolution by Title Only for Area 2.
	A RESOLUTION OF THE CITY COUNCIL OF THE CITY OF LA GRANDE, UNION COUNTY, OREGON, DECLARING CERTAIN TERRITORY ANNEXED TO THE CITY OF LA GRANDE, UNION COUNTY, OREGON; SPECIFICALLY, PROPERTIES LOCATED WITHIN "AREA 2" IN TOWNSHIP 3 SOUTH, RANGE 38 EAST, SECTION 05AB, TAX LOTS 2300, 3500, 3602, 3607, 3610, 3611, and 3701; AND, ALL OF THE ADJACENT MAPLE STREET AND RUSSELL AVENUE RIGHTS-OF-WAY EXTENDING TO THE INTERSECTION OF MAPLE STREET AND RUSSELL AVENUE; AND, REMOVING

VOTE MSC: 5-0 MIESNER Upon May read the p A RESOL LA GRANI CERTAIN LA GRANI PROPERT SOUTH, F AND 3200 RIGHT-OF THE SO

VOTE

VOTE

SAID PROPERTY FROM THE LA GRANDE RURAL FIRE PROTECTION DISTRICT [4848]

MSC: 5-0 (Yes: ROCK, GLABE, HOWARD, KING, and MIESNER; No: None)

Upon Mayor ROCK's request, City Recorder STOCKHOFF read the proposed Resolution by Title Only for Area 3.

A RESOLUTION OF THE CITY COUNCIL OF THE CITY OF LA GRANDE, UNION COUNTY, OREGON, DECLARING CERTAIN TERRITORY ANNEXED TO THE CITY OF LA GRANDE, UNION COUNTY, OREGON; SPECIFICALLY, PROPERTIES LOCATED WITHIN "AREA 3" IN TOWNSHIP 3 SOUTH, RANGE 38 EAST, SECTION 05AB, TAX LOTS 3000 AND 3200; AND, ALL OF THE ADJACENT N. MAPLE STREET RIGHT-OF-WAY EXTENDING FROM Z AVENUE, NORTH TO THE SOUTH BOUNDARY OF TAX LOT 3500; AND, REMOVING SAID PROPERTY FROM THE LA GRANDE RURAL FIRE PROTECTION DISTRICT [4849]

MSC: 5-0 (Yes: ROCK, GLABE, HOWARD, KING, and MIESNER; No: None)

Upon Mayor ROCK's request, City Recorder STOCKHOFF read the proposed Resolution by Title Only for Area 4.

A RESOLUTION OF THE CITY COUNCIL OF THE CITY OF LA GRANDE, UNION COUNTY, OREGON, DECLARING CERTAIN TERRITORY ANNEXED TO THE CITY OF LA GRANDE, UNION COUNTY, OREGON; SPECIFICALLY, PROPERTIES LOCATED WITHIN "AREA 4" IN TOWNSHIP 3 SOUTH, RANGE 38 EAST, SECTION 05AB, TAX LOTS 3900 AND 3902; AND, ALL OF THE ADJACENT N. PINE STREET RIGHT-OF-WAY EXTENDING SOUTH TO Z AVENUE; AND, REMOVING SAID PROPERTY FROM THE LA GRANDE RURAL FIRE PROTECTION DISTRICT [4850]

MSC: 5-0 (Yes: ROCK, GLABE, HOWARD, KING, and MIESNER; No: None)

Upon Mayor ROCK's request, City Recorder STOCKHOFF read the proposed Resolution by Title Only for Area 5.

A RESOLUTION OF THE CITY COUNCIL OF THE CITY OF LA GRANDE, UNION COUNTY, OREGON, DECLARING CERTAIN TERRITORY ANNEXED TO THE CITY OF LA GRANDE, UNION COUNTY, OREGON; SPECIFICALLY, PROPERTIES LOCATED WITHIN "AREA 5" IN TOWNSHIP 3 SOUTH, RANGE 38 EAST, SECTION 05AB, TAX LOTS 4300, 4400, AND 4401; AND, ALL OF THE ADJACENT RUSSELL AVENUE, EXTENDING WEST FROM INTERSTATE 84 TO THE

> EAST BOUNDARY OF AREA 2; AND, ALL OF N. CHERRY STREET RIGHT-OF-WAY EXTENDING NORTH TO INTERSTATE 84; AND, REMOVING SAID PROPERTY FROM THE LA GRANDE RURAL FIRE PROTECTION DISTRICT [4851]

> MSC: 5-0 (Yes: ROCK, GLABE, HOWARD, KING, and MIESNER; No: None)

Upon Mayor ROCK's request, City Recorder STOCKHOFF read the proposed Resolution by Title Only for Area 6.

A RESOLUTION OF THE CITY COUNCIL OF THE CITY OF LA GRANDE, UNION COUNTY, OREGON, DECLARING CERTAIN TERRITORY ANNEXED TO THE CITY OF LA GRANDE, UNION COUNTY, OREGON; SPECIFICALLY, PROPERTIES LOCATED WITHIN "AREA 6" IN TOWNSHIP 3 SOUTH, RANGE 38 EAST, SECTION 05AB, TAX LOTS 5000 and 5001; AND, ALL OF THE ADJACENT N. CHERRY STREET RIGHT-OF-WAY EXTENDING FROM Z AVENUE; AND, REMOVING SAID PROPERTY FROM THE LA GRANDE RURAL FIRE PROTECTION DISTRICT [4852]

MSC: 5-0 (Yes: ROCK, GLABE, HOWARD, KING, and MIESNER; No: None)

Upon Mayor ROCK's request, City Recorder STOCKHOFF read the proposed Resolution by Title Only for Area 7.

A RESOLUTION OF THE CITY COUNCIL OF THE CITY OF LA GRANDE, UNION COUNTY, OREGON, DECLARING CERTAIN TERRITORY ANNEXED TO THE CITY OF LA GRANDE, UNION COUNTY, OREGON; SPECIFICALLY, PROPERTIES LOCATED WITHIN "AREA 7" IN TOWNSHIP 3 SOUTH, RANGE 38 EAST, SECTION 05AA, TAX LOTS 1800, 1805, 1806, and 1901; AND, ALL OF N. CHERRY STREET RIGHT-OF-WAY EXTENDING SOUTH FROM ANNEXATION AREA 5 TO ANNEXATION AREA 6; AND, ALL OF THE ADJACENT Z AVENUE RIGHT-OF-WAY, EXTENDING EAST FROM N. CHERRY STREET; AND, REMOVING SAID PROPERTY FROM THE LA GRANDE RURAL FIRE PROTECTION DISTRICT [4853]

MSC: 5-0 (Yes: ROCK, GLABE, HOWARD, KING, and MIESNER; No: None)

Upon Mayor ROCK's request, City Recorder STOCKHOFF read the proposed Resolution by Title Only for Area 8.

A RESOLUTION OF THE CITY COUNCIL OF THE CITY OF LA GRANDE, UNION COUNTY, OREGON, DECLARING CERTAIN TERRITORY ANNEXED TO THE CITY OF

VOTE

VOTE

VOTE

> LA GRANDE, UNION COUNTY, OREGON; SPECIFICALLY, **PROPERTY LOCATED WITHIN "AREA 8" IN TOWNSHIP 3** SOUTH, RANGE 38 EAST, SECTION 5DB, TAX LOT 100; AND, ALL OF THE ADJACENT V AVENUE RIGHT-OF-WAY EXTENDING WEST TO THE EXISTING LA GRANDE CITY LIMITS BOUNDARY; AND ALL OF THE ADJACENT N. WILLOW STREET RIGHT-OF-WAY; AND, REMOVING SAID PROPERTY FROM THE LA GRANDE RURAL FIRE **PROTECTION DISTRICT [4854]**

> MSC: 5-0 (Yes: ROCK, GLABE, HOWARD, KING, and MIESNER; No: None)

> Upon Mayor ROCK's request, City Recorder STOCKHOFF read the proposed Resolution by Title Only for Area 9.

> A RESOLUTION OF THE CITY COUNCIL OF THE CITY OF LA GRANDE, UNION COUNTY, OREGON, DECLARING CERTAIN TERRITORY ANNEXED TO THE CITY OF LA GRANDE, UNION COUNTY, OREGON; SPECIFICALLY, PROPERTY LOCATED AT 80 OAK STREET, WITHIN "AREA 9" IN TOWNSHIP 3 SOUTH, RANGE 38 EAST, SECTION 18, TAX LOT 500 [4855]

> MSC: 5-0 (Yes: ROCK, GLABE, HOWARD, KING, and MIESNER; No: None)

None.

NEW BUSINESS

UNFINISHED BUSINESS

a. Consider: Resolution: Adopting the City of La Grande Natural Hazards Mitigation Plan

STAFF REPORT

Mayor ROCK requested the Staff Report.

Kyle Carpenter, Public Works Director

CARPENTER stated that natural disasters occur when natural hazard events impact people, structures, and the environment. The dramatic increase in the costs associated with natural disasters over the past decades have fostered interest in identifying and implementing effective means of reducing these impacts. Natural hazards mitigation planning was a process for identifying and understanding the hazards facing a jurisdiction and prioritizing actions that the jurisdiction can take to reduce injuries and deaths; damage to buildings, critical facilities, and infrastructure; interruption in essential services; economic hardship; and environmental harm. Reducing impacts also speeds up recovery and lowers costs.

VOTE

VOTE

> CARPENTER noted the City of La Grande was previously covered under a Multi-Jurisdictional Natural Hazards Mitigation Plan (NHMP) which expired on June 5, 2019. The absence of an adopted plan, approved by the Federal Emergency Management Agency (FEMA), removed the City's eligibility to receive funds from several Federal and State assistance and grant programs. In cooperation with The Department of Land Conservation and Development (DLCD), City Staff developed a City specific hazard mitigation plan for adoption. **DLCD** utilized a Hazard Mitigation Grant Program (HMGP-PF-FM-5327) grant to assist the City with updating the NHMP, which generally required a 25% nonfederally-funded cost share. However, the cost share for this specific grant was provided by the State of Oregon with funds appropriated under House Bill 5006 (2021). The developed plan was a 480-page document that was currently in the final review process with FEMA, with a final approval anticipated in early January, 2024. City Staff was requesting Council to adopt the City of La Grande Hazard Mitigation Plan as an official plan. Once the Council adopted this Resolution, the City would provide the Resolution and Oregon Department of Emergency NHMP to the Management and the Federal Emergency Management Agency Region 10 officials to enable final approval of the City of La Grande Natural Hazards Mitigation Plan.

> HOWARD asked if the City would be double covered under this mitigation plan which would include taking advantage of County funds for emergencies, to which STROPE explained it would depend upon the emergency if Union County would provide funds specifically allocated to the City.

PUBLIC COMMENTS

COUNCIL DISCUSSION

MOTION

None.

MIESNER asked if the City would have to match the funds, to which CARPENTER answered that it would depend on the program that the City qualified for. He described an example program called 'flood mitigation assistance' that would pay 75% of the project cost and the City would have to pay 25% of the project cost to fix the culvert on 18th Street. MIESNER asked if Public Works had the funds for this project, to which CARPENTER explained funds had been saved for that particular project but if they could be allocated to other projects, it would be beneficial for the City.

The following Motion was introduced by GLABE; MIESNER providing the Second:

<u>MOTION:</u> I move that the proposed Resolution adopting the City of La Grande Natural Hazards Mitigation Plan be read by Title Only, Put to a Vote, and Passed.

COUNCIL DISCUSSION

None.

Upon Mayor ROCK's request, City Recorder STOCKHOFF read the proposed Resolution by Title Only.

A RESOLUTION OF THE CITY COUNCIL OF THE CITY OF LA GRANDE, UNION COUNTY, OREGON, ADOPTING THE CITY OF LA GRANDE NATURAL HAZARDS MITIGATION PLAN [4856]

MSC: 5-0 (Yes: ROCK, GLABE, HOWARD, KING, and MIESNER; No: None)

b. <u>Consider</u>: Awarding Contract for Analysis and Establishment of System Development Charges

STAFF REPORT

VOTE

Mayor ROCK requested the Staff Report.

Kyle Carpenter, Public Works Director

CARPENTER stated in response to Council discussion during their annual Retreat, as well as numerous work sessions, City Staff issued a Request for Proposals (RFP) in November, 2023, for the review and adoption of System Development Charge (SDC) methodology for the water, sanitary sewer, storm sewer, and transportation divisions. After a prolonged advertising period, one proposal was received and after thorough evaluation, was determined to be a through and complete submittal. The proposal from FCS Group was recommended for Council approval to enter into a contract for professional services, subject to the City negotiating a contract for services within the available funding.

CARPENTER noted the contract would provide the following services:

- 1. The consultant would hold a kickoff meeting to align expectations of the project team and outline the required data request to the City.
- 2. Provide technical analyses of the data resulting in the maximum defensible SDCs for water, sanitary sewer, storm sewer, and transportation. Analysis would also provide an outline of the calculation of the reimbursement portion of the proposed fees, an outline of the calculation of the improvement portion of the proposed fees, and providing the available options for adjusting the cost basis of the fees as well as the fee schedules for the four SDCs.
- **3.** Assistance in the communication of the results of the technical analyses to meet the state requirements for

> SDC public hearings and fee adoption. Consultant would provide an on-site presentation of the analyses to the City Council, provide a template for the public hearing notice, and deliver presentations in support of the SDC public hearing.

> In response to GLABE's question, CARPENTER answered that the timeline to complete this would be by July 1, 2024, which allowed time to update Ordinances and adopt the System Development Charges (SDC) in the new budget year. If the contract was awarded by mid-January, he was hopeful the work would be completed on time.

PUBLIC COMMENTS

COUNCIL DISCUSSION

MOTION

COUNCIL DISCUSSION

VOTE

c. <u>Consider</u>: Ratifying Councilor Board, Committee and Commission Assignments for Calendar Year 2024 The following Motion was introduced by MIESNER; HOWARD providing the Second:

<u>MOTION</u>: I move that we award the La Grande System Development Charges Analysis and Establishment contract to the FCS Group within available funding and authorize the City Manager to finalize and sign all required documents.

None.

None.

None.

MSC: 5-0 (Yes: ROCK, GLABE, HOWARD, KING, and MIESNER; No: None)

Justin ROCK, Mayor

Each January Councilors are provided with a list of Boards, Commissions and Committees established by other agencies to which Councilors are appointed as City Representatives. Councilors prioritize and submit to the Mayor their preferences as Representatives or Alternates to these Boards, Commissions and Committees. Their choices are forwarded to the Mayor prior to this evening's Session for determination of selection.

In situations where multiple Councilors are interested in Representation or Alternate positions for the same group, a discussion takes place during the Session to determine the actual Representative or Alternate.

COUNCIL DISCUSSION

The Council Committee Assignments were made as follows:

> Chamber of Commerce Board of Directors Representative: Molly King Alternate: Justin Rock Council Audit Committee

Representative: David Glabe Representative: Nicole Howard

Northeast Oregon Housing Authority Board of Directors Representative: Mary Ann Miesner Alternate: David Glabe

Union County Airport Commission Representative: David Glabe Alternate: Corrine Dutto

Union County Safe Communities Coalition Representative: Corrine Dutto Alternate: Justin Rock

Union County Senior Council Representative: Mary Ann Miesner Alternate: Denise Wheeler

Union County Tourism Promotion Advisory Committee Representative: Nicole Howard Alternate: Molly King

d. <u>Consider</u>: Appointing Citizens to Various Committees and Commissions

MOTION

VOTE

MOTION

COUNCIL DISCUSSION

Justin ROCK, Mayor

The following Motion was introduced by ROCK; HOWARD providing the Second:

<u>Motion</u>: I move that Peter Donovan and Meredee Lloyd be appointed to the Air Quality Commission, each for a threeyear term, which will expire December 31, 2026.

None.

MSC: 5-0 (Yes: ROCK, GLABE, HOWARD, KING, and MIESNER; No: None)

The following Motion was introduced by ROCK; HOWARD providing the Second:

<u>Motion</u>: I move that Nicholas Avila and Taylor Scroggins be appointed to the Arts Commission, each for three-year term, which will expire December 31, 2026.

COUNCIL DISCUSSION	None.
VOTE	MSC: 5-0 (Yes: ROCK, GLABE, HOWARD, KING, and MIESNER; No: None)
	The following Motion was introduced by ROCK; MIESNER providing the Second:
ΜΟΤΙΟΝ	<u>Motion</u> : I move that Megan Keating and Roxie Ogilvie be appointed to the Budget Committee, each for a three-year term, which will expire December 31, 2026; and Toni Smith be appointed for a two-year term, which will expire on December 31, 2025.
COUNCIL DISCUSSION	None.
VOTE	MSC: 5-0 (Yes: ROCK, GLABE, HOWARD, KING, and MIESNER; No: None)
	The following Motion was introduced by ROCK; MIESNER providing the Second:
ΜΟΤΙΟΝ	<u>Motion</u> : I move that Toni Smith and Lia Spiegel be appointed to the Community Landscape and Forestry Commission, each for a three-year term, which will expire on December 31, 2026.
COUNCIL DISCUSSION	None.
VOTE	MSC: 5-0 (Yes: ROCK, GLABE, HOWARD, KING, and MIESNER; No: None)
	The following Motion was introduced by ROCK; HOWARD providing the Second:
ΜΟΤΙΟΝ	<u>Motion</u> : I move that Cassie Hibbert be appointed to the Landmarks Advisory Commission, for a three-year term, which will expire on December 31, 2026.
COUNCIL DISCUSSION	None.
VOTE	MSC: 5-0 (Yes: ROCK, GLABE, HOWARD, KING, and MIESNER; No: None)
	The following Motion was introduced by ROCK; MIESNER providing the Second:
MOTION	<u>Motion</u> : I move that Meredee Lloyd and Ryan Zastrow be appointed to the Library Advisory Commission, each for a four-year term which will expire December 31, 2027.

COUNCIL DISCUSSION	None.
VOTE	MSC: 5-0 (Yes: ROCK, GLABE, HOWARD, KING, and MIESNER; No: None)
	The following Motion was introduced by ROCK; HOWARD providing the Second:
MOTION	<u>Motion</u> : I move that Mike Remily and Rodney Sands be appointed to the Parking, Traffic Safety and Street Maintenance Advisory Commission, each for a three-year term, which will expire on December 31, 2026.
COUNCIL DISCUSSION	None.
VOTE	MSC: 5-0 (Yes: ROCK, GLABE, HOWARD, KING, and MIESNER; No: None)
	The following Motion was introduced by ROCK; HOWARD providing the Second:
MOTION	<u>Motion</u> : I move that Max Koltuv be appointed to the Planning Commission, for a four-year term which will expire on December 31, 2027.
COUNCIL DISCUSSION	None.
VOTE	MSC: 5-0 (Yes: ROCK, GLABE, HOWARD, KING, and MIESNER; No: None)
STAFF COMMENTS	CARPENTER announced a project that Public Works had collaborated on with the Department of Environmental Quality (DEQ) had been completed. Air monitoring stations were placed in the City and were up and running. There would be an app to access each station's readings as well as other air related information in the near future.
	CARPENTER noted that Public Works had been working with Union County on the mass text notifications for snow plowing, leaf removal, and street closures. An option was found that was free and signing up for these notifications would be available in the next two weeks.
CITY MANAGER COMMENTS	STROPE informed the Council that an extension was requested for the submission of the City's audit. A future work session was scheduled for January 29, 2024, to discuss the audit.
	STROPE reminded the Council of the upcoming retreat on the 22 nd and 23 rd of January, 2024. He was currently working on the topic list and a draft would be sent to the Council next week.

CITY COUNCIL COMMENTS

MIESNER thanked everybody for the success of the New Year's Eve ball drop that occurred downtown in La Grande. She acknowledged a few issues that occurred during the event and extended her apology for the mishaps. Overall, she felt the event was successful.

Mayor ROCK thanked those who sent holiday cards to the Council and wished everyone a Happy New Year.

There being no further business to come before this Regular Session of the Council, Mayor ROCK adjourned the meeting to the Urban Renewal Agency Session at 6:51 p.m. The Council is scheduled to meet again in Regular Session on Wednesday, February 7, 2024, at 6:00 p.m., in the Council Chambers of City Hall, 1000 Adams Avenue, La Grande, Oregon.

Stacey M. Stockhoff City Recorder Justin B. Rock Mayor

APPROVED: _____

CITY of LA GRANDE

COUNCIL ACTION FORM

Council Meeting Date: February 7, 2024

PRESENTER: Gary Bell, Police Chief

<u>COUNCIL ACTION</u>: CONSIDER APPROVING OLCC LIQUOR LICENSE APPLICATION; LA GRANDE LIQUOR AND SMOKE SHOPPE

- 1. <u>MAYOR</u>: Request Staff Report.
- 2. <u>MAYOR</u>: Invite Public Comments.
- 3. MAYOR: Invite Council Discussion.
- 4. <u>MAYOR</u>: Entertain Motion:

Suggested Motion: I move that the OLCC Liquor License Application for Change of Ownership and Additional Privilege, Off Premises for La Grande Liquor and Smoke Shoppe, be approved and signed by the Mayor.

- 5. <u>MAYOR</u>: Invite Additional Council Discussion.
- 6. <u>MAYOR</u>: Ask for the Vote.

<u>EXPLANATION</u>: Deepika Verma has applied for an OLCC liquor license for a Change of Ownership and Additional Privilege, Off Premises doing business as La Grande Liquor and Smoke Shoppe, located at 2212 Island Ave. Suite 7, La Grande, Oregon, 97850. Deepika Verma is a Union County resident.

An Additional Privilege, Off Premises allows the establishment to sell at retail to consumers for consumption off licensed premises: malt beverages, wine and cider in factory-sealed containers and securely covered containers (growler). They may deliver factory-sealed containers and securely covered containers (growlers) of malt beverages, wine and cider direct to consumer for consumption off licensed premises. They are also eligible to apply to provide sample tastings for consumption on the premises.

The City Manager recommends approval of this Agenda item as presented by Staff.

*****	***************************************	***************************************
Reviewed By: (Initial)		COUNCIL ACTION (Office Use Only)
City Manager City Recorder Aquatics Division Building Department ED Department Finance Fire Department	Human Resources Dept Library Parks Department Planning Department Police Department Public Works Department	Motion Passed Motion Failed; Action Tabled: Vote: Resolution Passed Effective Date:

Ordinance Adopted	l
First Reading:	
Second Reading:	
Effective Date:	

Page 1 of 4 **Check** the appropriate license request option:

□ <u>New Outlet</u> | X <u>Change of Ownership</u> | □ <u>Greater Privilege</u> | □ <u>Additional Privilege</u>

Select the license type you are applying for.

More information about all license types is available online.

Full On-Premises

□ Commercial

□Caterer

□ Public Passenger Carrier

□ Other Public Location

□ For Profit Private Club

□Nonprofit Private Club

Winery

□ Primary location

Additional locations: □2nd □3rd □4th □5th

Brewery

□ Primary location

Additional locations: □2nd □3rd

Brewery-Public House

□ Primary location

Additional locations: □2nd □3rd

Grower Sales Privilege

□ Primary location

Additional locations: 2nd 3rd

Distillery

Primary location

Additional tasting locations: (Use the DISTT form HERE)

Limited On-Premises

Off Premises

□ Warehouse

U Wholesale Malt Beverage and Wine

LOCAL GOVERNMENT USE ONLY

LOCAL GOVERNMENT After providing your recommendation, return this form to the applicant WITH the recommendation marked below

Name of City OR County (not both)

Please make sure the name of the Local Government is printed legibly or stamped below

Date application received:

Optional: Date Stamp Received Below

Recommend this license be granted Recommend this license be denied

Printed Name

Date

Signature

□ No Recommendation/Neutral

La Grande Liquor and Smoke Shoppe

Trade Name

Page 2 of 4

5.1

1

APPLICANT INFORMATION

Identify the applicants applying for the license. This is the entity (example: corporation or LLC) or individual(s) applying for the license. Please add an additional page if more space is needed.

Name of entity or individual applicant #1:	Name of entity or individual applicant #2:
Deepika Verma	
Name of entity or individual applicant #3:	Name of entity or individual applicant #4:

BUSINESS INFORMATION			Section of the sectio	eanna A' add ai barell thealqua dhalas
Trade Name of the Business (r	name customers will	see):		
La Grande Liquor and Smok	e Shoppe			
Premises street address (The p	hysical location of th	e busines	s and where the liquor lic	ense will be posted):
2212 Island Ave UNIT 102	.,		•	
City:	Zip Code:			County:
La Grande	97850		d Energe i sañ	Union
Business phone number: (541) 963-4386			Business email: omshivaallc	@outlook.com
Business mailing address (wh	ere we will send	any ite	ems by mail as desc	ribed in <u>OAR 845-004-0065[1]</u> .):
City:	State:			Zip Code:
Does the business address currently have an OLCC		Does the business	address currently have an OLCC	
liquor license? 🖾 Yes 🔲 No		marijuana license? 🔲 Yes 🛛 No		
APPLICATION CONTACT INFO an applicant or licensee, the Author	RMATON — Provi ized Representativ	ide the p e Form r	point of contact for this must be completed and	application. If this individual is <u>no</u> t I submitted with this application.
Application Contact Name:				
Deepika Verma				
Phone number:		Emai	l:	
		omsh	nivaallc@outlook.	com

Page 4 of 4

Applicant Signature(s): Each individual listed in the applicant information box on page 2 (entity or individuals applying for the license) must sign the application.

If an applicant listed in the applicant information box on page 2 is an entity (such as a corporation or limited liability company), at least one member or officer of the entity must sign the application.

- Each applicant listed in the "Application Information" section of this form has read and understands OAR 845-006-0362 and attests that:
- 1. Upon licensure, each licensee is responsible for the conduct of others on the licensed premises, including in outdoor areas.
- 2. The licensed premises will be controlled to promote public safety and prevent problems and violations, with particular emphasis on preventing minors from obtaining or consuming alcoholic beverages, preventing over-service of alcoholic beverages, preventing open containers of alcoholic beverages from leaving the licensed premises unless allowed by OLCC rules, and preventing noisy, disorderly, and unlawful activity on the licensed premises.

I attest that all answers on all forms and documents, and all information provided to the OLCC as a part of this application, are true and complete.

Deepika Verma		12/26/2023
Applicant name	Signature -	Date
Applicant name	Signature	Date
Applilcant name	Signature	Date
Applicant name	Signature	Date

Applicant/Licensee Representative(s): If you would like to designate a person/entity to act on your behalf you must complete the Authorized Representative Form. You may submit the form with the application or anytime thereafter. The form must be received by the OLCC before the representative can receive or submit information for the applicant.

Please note that applicants/licensees are responsible for all information provided, even if an authorized representative submits additional forms on behalf of the applicant.

Page 1 of 4 **Check** the appropriate license request option:

□ <u>New Outlet</u> | □ <u>Change of Ownership</u> | □ <u>Greater Privilege</u> | X <u>Additional Privilege</u>

Select the license type you are applying for.

More information about all license types is available online.

Full On-Premises

□ Commercial

□Caterer

□ Public Passenger Carrier

□ Other Public Location

□ For Profit Private Club

□Nonprofit Private Club

Winery

□ Primary location

Additional locations: □2nd □3rd □4th □5th

Brewery

□ Primary location

Additional locations:
2nd
3rd

Brewery-Public House

□ Primary location

Additional locations: □2nd □3rd

Grower Sales Privilege

□ Primary location

Additional locations: □2nd □3rd

Distillery

□ Primary location

Additional tasting locations: (Use the DISTT form HERE)

Limited On-Premises

- Off Premises
- U Warehouse
- □ Wholesale Malt Beverage and Wine

LOCAL GOVERNMENT USE ONLY

LOCAL GOVERNMENT After providing your recommendation, return this form to the applicant WITH the recommendation marked below

Name of City OR County (not both)

Please make sure the name of the Local Government is printed legibly or stamped below

Date application received:

Optional: Date Stamp Received Below

Recommend this license be granted
 Recommend this license be denied
 No Recommendation/Neutral

Printed Name

Date

Signature

La Grande Liquor and Smoke Shoppe Trade Name

Page 2 of 4

1

APPLICANT INFORMATION

Identify the applicants applying for the license. This is the entity (example: corporation or LLC) or individual(s) applying for the license. Please add an additional page if more space is needed.

Name of entity or individual applicant #1:	Name of entity or individual applicant #2:
Deepika Verma	
Name of entity or individual applicant #3:	Name of entity or individual applicant #4:

BUSINESS INFORMATION	n na hair i na	n an	energy and the fail of the second second
Trade Name of the Busines	20 KOMM		
La Grande Liquor and Sm	loke Shoppe	nift sk	
Premises street address (Th 2212 Island Ave Ste 7	e physical location of the busine	ess and where the liquor lic	ense will be posted):
City:	Zip Code:	n in Statistics (f	County:
La Grande	97850		Union
Business phone number: (541) 963-4386		Business email: omshivaallc	@outlook.com
Business mailing address (where we will send any it	ems by mail as desc	ribed in <u>OAR 845-004-0065[1]</u> .):
City:	State:	Second Strategy	Zip Code:
Does the business address currently have an OLCC liquor license? XYes No		Does the business address currently have an OLCC marijuana license? Yes XNo	
APPLICATION CONTACT IN an applicant or licensee, the Auth	ORMATON – Provide the norized Representative Form	point of contact for this must be completed and	application. If this individual is <u>no</u> t I submitted with this application.

Application Contact Name:

Deepika Verma

Phone number:	Email:	
	omshivaallc@outlook.com	

Page 4 of 4

Applicant Signature(s): Each individual listed in the applicant information box on page 2 (entity or individuals applying for the license) must sign the application.

If an applicant listed in the applicant information box on page 2 is an entity (such as a corporation or limited liability company), at least one member or officer of the entity must sign the application.

- Each applicant listed in the "Application Information" section of this form has read and understands OAR 845-006-0362 and attests that:
- 1. Upon licensure, each licensee is responsible for the conduct of others on the licensed premises, including in outdoor areas.
- 2. The licensed premises will be controlled to promote public safety and prevent problems and violations, with particular emphasis on preventing minors from obtaining or consuming alcoholic beverages, preventing over-service of alcoholic beverages, preventing open containers of alcoholic beverages from leaving the licensed premises unless allowed by OLCC rules, and preventing noisy, disorderly, and unlawful activity on the licensed premises.

I attest that all answers on all forms and documents, and all information provided to the OLCC as a part of this application, are true and complete.

Deepika Verma		12/26/2023
Applicant name	Sighature	Date
Applicant name	Signature	Date
Applilcant name	Signature	Date
Applicant name	Signature	Date

Applicant/Licensee Representative(s): If you would like to designate a person/entity to act on your behalf you must complete the Authorized Representative Form. You may submit the form with the application or anytime thereafter. The form must be received by the OLCC before the representative can receive or submit information for the applicant.

Please note that applicants/licensees are responsible for all information provided, even if an authorized representative submits additional forms on behalf of the applicant.

CITY of LA GRANDE

COUNCIL ACTION FORM

Council Meeting Date: February 7, 2024

PRESENTER: Heather Rajkovich, Finance Director

<u>COUNCIL ACTION</u>: CONSIDER AUTHORIZING MAYOR TO SIGN LETTER FOR AUDIT FINDING CORRECTIVE PLAN

- 1. <u>MAYOR</u>: Request Staff Report.
- 2. <u>MAYOR</u>: Invite Public Comments.
- 3. <u>MAYOR:</u> Invite Council Discussion.
- 4. <u>MAYOR</u>: Entertain Motion:

Suggested Motion: I move that we authorize the Mayor to sign the letter prepared to the State of Oregon Audit Division.

Second Reading: _____ Effective Date: _____

- 5. <u>MAYOR</u>: Invite Additional Council Discussion.
- 6. <u>MAYOR</u>: Ask for the Vote.

EXPLANATION: Each year Council receives a copy of the audit which includes a letter which is used to further clarify standards and provides guidance on communicating matters related to an entity's internal control over financial reporting identified in an audit of financial statements.

Per the requirements of ORS 297.466(2), it is required that the governing body shall adopt a plan of action to address deficiencies within thirty (30) days after filing an audit report with the Secretary of State under ORS 297.465 (Standards of Audits) and shall file with the secretary, a copy of the plan of action if there are matters requiring correction. On January 29, 2024, the City's Auditor met with the City Council and Staff in a Work Session to discuss the audit and the attached letter outlining the planned corrective actions the City will take which complies with this requirement.

The City Manager recommends the letter be signed and forwarded to the State Audits division as presented by Staff.

*****	*****	*****	*****	***************************************
Reviewed By : (Initial) City Manager City Recorder Aquatics Division Building Department ED Department Finance Fire Department		Human Resources Dept Library Parks Department Planning Department Police Department Public Works Department		COUNCIL ACTION (Office Use Only) Motion Passed Motion Failed; Action Tabled: Vote: Resolution Passed Effective Date: Ordinance Adopted First Reading:

	L
THE HUB OF NORTHEASTERN OR	EGON

Finance/Water P.O. Box 670 La Grande, OR 97850 541-962-1313 fax 541-962-1322 EIN 93-6002197

LA GRANDE

February 7, 2024

Oregon Secretary of State Audits Division Public Service Building Suite 500 255 Capitol St. NE Salem, OR 97310

CITY OF

RE: Audit Finding Corrective Action Plan for the City of La Grande

The City of La Grande respectfully submits the following corrective action plan to address the deficiencies noted within the SAS 115 (included) on our annual audit report for the period ending June 30, 2023, per the requirements of ORS 297.465:

Deficiencies in internal control considered a significant deficiency:

<u>Condition and criteria</u>: There were journal entries to adjust capital asset additions and corresponding depreciation in both the water and sewer fund.
 <u>Cause</u>: There were assets that were included as additions that were not completely installed by fiscal year end.

<u>Actions taken or planned</u>: The Finance department will work on cross training staff on the year end closing for capital assets. This will allow a second review of year end closing for capital assets.

<u>Condition and criteria</u>: An adjustment was made to record interest income from the state LGIP investment account for June 2023 interest included in the June account statement with a July 1 date.
 <u>Cause</u>: Interest was received in account on July 1, therefore it was included as revenue for July, 2023, rather than June, 2023.

<u>Actions taken or planned</u>: June LGIP investment interest will be posted as June investment income and as a deposit in transit.

Respectfully,

Justin Rock Mayor, City of La Grande

CITY of LA GRANDE

COUNCIL ACTION FORM

Council Meeting Date: February 7, 2024

PRESENTER: Michael Boquist, Community Development Director

<u>COUNCIL ACTION</u>: PUBLIC HEARING AND FIRST READING BY TITLE ONLY OF PROPOSED ORDINANCE AMENDING THE GOAL 9 CHAPTER OF THE LA GRANDE COMPREHENSIVE PLAN

- 1. <u>MAYOR</u>: Open the Public Hearing and ask the City Recorder to read the Rules of Order in their entirety.
- 2. MAYOR: Request Staff Report.
- 3. <u>MAYOR</u>: Invite Public Testimony from those in Favor, in Opposition, and ending with those Neutral to the proposed Ordinance.
- 4. MAYOR: Invite Council Discussion.
- 5. <u>MAYOR</u>: Ask the City Recorder to Read the proposed Ordinance for the First Time by Title Only.
- 6. <u>MAYOR</u>: Announce that the Public Hearing is Continued to March 6, 2024, at which time the proposed Ordinance is scheduled to be read a Second Time by Title Only and considered for Adoption.

EXPLANATION: The Goal 9 – Economic Development Chapter of the City of La Grande Comprehensive Plan Ordinance 3255, Series 2022, is proposed to be amended, with the entire Goal 9 Chapter being repealed and replaced with the updated Economic Opportunities Analysis that was completed in September, 2023, along with updated economic development goals and policies which were reviewed and recommended for approval by the Urban Renewal Advisory Commission (URAC) and Planning Commission.

See attached Draft Decision Order for more information.

The City Manager recommends that the City Council proceed with the First Reading by Title Only of the proposed Ordinance.

*****	*****	*****	******	***************
Reviewed By : (Initial) City Manager City Recorder Aquatics Division Building Department ED Department Finance Fire Department	***************************************	Human Resources Dept Library Parks Department Planning Department Police Department Public Works Department	**************************************	

Ordinance Adopted #
First Reading:
Second Reading:
Effective Date:

RULES OF ORDER FOR A LEGISLATIVE PUBLIC HEARING

CITY RECORDER READS TO THE PUBLIC:

- A. These Rules of Order are applicable to the Public Hearing for considering amendments to the Goal 9 Chapter of the City of La Grande Comprehensive Plan.
- B. This is a legislative hearing, therefore Councilor ex parte or pre-hearing contact does not apply.
- C. The Hearing will proceed as follows:
 - 1. The Mayor will open the Public Hearing and request the Staff Report.
 - 2. The Mayor will then accept public testimony relating to the matter. There is a three-minute time limit for testimony. The order of testimony this evening will begin with that of Proponents (those in favor), followed by Opponents (those opposed), and ending with those Neutral to the Ordinance being adopted.
 - 3. The proceedings are being electronically recorded, to be converted to written Minutes. When testifying, please step to the podium and **clearly print** your name and address on the speaker sign-in sheet. Please **state** <u>only</u> your name before addressing the Council.
 - 4. Members of the City Council may ask questions of the Staff at any time.
 - 5. Subsequent to deliberation, the Mayor will close the Hearing.

CITY of LA GRANDE ORDINANCE NUMBER SERIES 2024

AN ORDINANCE OF THE CITY COUNCIL OF THE CITY OF LA GRANDE, UNION COUNTY, OREGON, AMENDING THE STATEWIDE GOAL CHAPTER 9 OF THE CITY OF LA GRANDE COMPREHENSIVE PLAN; RECODIFYING THE COMPREHENSIVE PLAN; REPEALING ORDINANCE NUMBER 3255, SERIES 2022, AND ALL OTHER ORDINANCES OR PARTS OF ORDINANCES IN CONFLICT HEREWITH; AND DECLARING AN EFFECTIVE DATE

WHEREAS, Oregon Administrative Rules (OAR) 660, Division 9, includes Statewide Planning Goal 9 (Economic Development), with the intent for cities to provide an adequate land supply for economic development and employment growth; and,

WHEREAS, Oregon Administrative Rules (OAR) 660, Division 9, provides requirements for conducting an economic opportunities analysis (EOA) and forecasting commercial and industrial employment land needs, which are to be adopted and implemented through the Goal 9 Chapter of a city's comprehensive plan; and,

WHEREAS, in February, 2023, the City of La Grande entered into a contract with Points Consulting, LLC, to conduct an EOA in conformance with Oregon Administrative Rules (OAR) 660, Division 9; and,

WHEREAS, the EOA was completed in October, 2023, identifying a net job growth over the next 20-years (2023-2043) of +7.5% to +12%, which forecasts a need of 31 additional acres of industrial land and 28 additional acres of commercial land over this period. When taking other qualitative factors into consideration, such as characteristics of parcel sizes and shapes, locations and geographic proximity to each other, site availability-willing sellers, and other factors, the Goal 9 EOA identifies a greater demand and need of +121 acres of industrial zoned land and +63 acres of commercially zoned land; and,

WHEREAS, in November, 2023, the City of La Grande Urban Renewal Advisory Commission met and recommended specific updates to the Comprehensive Plan Goal 9 goals and policies to support the conclusions and implementation of the EOA, as well as other long-range economic development efforts and goals; and,

WHEREAS, the City of La Grande City Council held a work session on January 8, 2024, to hear and discuss a presentation on final conclusions of the EOA, along with the Goal 9 goals and policies amendments recommended by the Urban Renewal Advisory Commission; and,

WHEREAS, the City of La Grande Planning Commission held the first evidentiary Public Hearing on January 9, 2024, to consider the proposed EOA and Comprehensive Plan Goal 9 amendments, and by unanimous vote recommended approval to the City of La Grande City Council.

NOW THEREFORE, THE CITY OF LA GRANDE ORDAINS AS FOLLOWS:

<u>Section 1</u>. The Comprehensive Plan text is hereby amended and recodified as provided in Exhibit A, attached hereto and by this reference incorporated herein as if fully set forth.

<u>Section 2</u>. The City Council of the City of La Grande, Union County, Oregon, shall and hereby does adopt the Findings of Fact and Conclusions of Law in the City Council Staff Report, dated March 6, 2024.

<u>Section 3</u>. Ordinance Number 3255, Series 2022, and all other Ordinances or parts of Ordinances in conflict herewith shall be and hereby are repealed.

City of La Grande Ordinance Number _____ Series 2024 Page 2 of 3

<u>Section 4</u>. <u>SEVERABILITY</u>. If any court of competent jurisdiction declares any Section of this Ordinance invalid, such decision shall be deemed to apply to that Section only and shall not affect the validity of the Ordinance as a whole or any part thereof other than the part declared invalid.

<u>Section 5.</u> <u>EFFECTIVE DATE.</u> This Ordinance shall become effective thirty (30) days after its adoption by the City Council of the City of La Grande, Union County, Oregon, and its approval by the Mayor; specifically, April 5, 2024.

ADOPTED AND APPROVED on this Sixth (6th) day of March, 2024, by ______ (___) of ______ (___) Councilors present and voting in the affirmative.

Justin B. Rock, Mayor

ATTEST:

Stacey M. Stockhoff City Recorder City of La Grande Ordinance Number _____ Series 2024 Page 3 of 3

EXHIBIT A

(NOTE: For the First and Second Reading of the proposed Ordinance by the City of La Grande City Council, only the following proposed Goal 9 amendment was provided in the draft Ordinance. The final adopted Ordinance to be signed by the Mayor will include the entire codified Comprehensive Plan, with the amended Goal 9 – Economic Development chapter inserted.)

BEFORE THE CITY OF LA GRANDE DRAFT – DECISION ORDER

File Number: 01-CPA-24

January 9, 2024

HEARING BODY(IES):	Planning Commission (Recommendation)	City Council (Final Decision)
HEARING DATE(S):	Tuesday, January 9, 2024	Wednesday, February 7, 2024 Wednesday, March 6, 2024
HEARING TIME(S):	6:00 p.m.	6:00 p.m.
HEARING LOCATION:	 6:00 p.m. City Hall Council Chambers, located at 1000 Adams Avenue, La Grande, Oregon. Members of the public may provide testimony in person, or may participate virtually. To participate virtually, please contact the Planning Division not later than 5:00 p.m. the day prior to the meeting. Community members may submit comments or questions in writing in advance of the meeting(s). Written comments need to be received by 5:00 p.m. on date of the scheduled meeting(s), which will be read during the public comment section of the Public Hearing. Issues which may provide the basis for an appeal to the Land Use Board of Appeals must be raised in writing and with sufficient specificity to enable the Planning Commission or City Council to respond to the issues. To submit written public comment, please email mboguist@cityoflagrande.org. 	

I. Application Information

Proposal:	The Goal 9 – Economic Development Chapter of the City of La Grande Comprehensive Plan Ordinance 3255, Series 2022, is proposed to be amended, with the entire Goal 9 Chapter being repealed and replaced with an updated Economic Opportunities Analysis that was completed in September 2023, along with updated economic development goals and policies.
Applicant:	City of La Grande, Community Development Department
Address/Location:	Not Applicable; the Goal 9 Chapter of the Comprehensive Plan applies City-wide.
Decision Order Prepared By:	Michael J. Boquist, Community Development Director

II. Schedule of Procedural and Public Hearing Requirements

In accordance with Land Development Code Ordinance 3266, Series 2023, Articles 9.3 and 9.4, Comprehensive Plan Amendments are subject to the City Council's review and decision authority, upon receiving a recommendation from the Planning Commission. In accordance with Article 9.5, public meetings and public hearings for the consideration of the proposal were scheduled as follows:

March 8, 2023	Stakeholder Outreach and Interviews
July 24, 2023	Joint Work Session, before the Planning Commission & City Council
November 16, 2023	Work Session, before the Urban Renewal Advisory Commission
December 4, 2023	.35-Day Required Notice to the DLCD
December 18, 2023	Public Notice Mailed to all Property Owners (City and UGB), 21- Days Minimum Required; and, Code Amendment materials posted on the City's website.
December 20, 2023	Public Notice Advertised in The Observer, Local Newspaper
January 8, 2024	City Council Work Session
January 9, 2024	Public Hearing #1, before the Planning Commission
February 7, 2024	Public Hearing #2, before the City Council, and First Reading of the adopting Ordinance by Title Only.
March 6, 2024	. Public Hearing #3, before the City Council, and Second Reading of the adopting Ordinance by Title Only.
March 7, 2024	DLCD Notice of City Adoption - Post Acknowledgement Plan Amendment (PAPA).
April, 2024	Public Hearing #4, before the Union County Planning Commission for Co-Adoption.
May, 2024 <u></u>	Public Hearing #5, before the Union County Board of Commissioners, and First Reading of the co-adopting Ordinance by Title Only.
June, 2024	Public Hearing #6, before the Union County Board of Commissioners, and Second Reading of the co-adopting Ordinance by Title Only.
June, 2024	DLCD Notice of County Adoption - Post Acknowledgement Plan Amendment (PAPA).

III. Public Notice Information

Public notice was issued in accordance with City and State laws. Notice was provided to the Oregon Department of Land Conservation and Development (DLCD) on December 4, 2023, at least 35-days before the first evidentiary hearing in accordance with OAR 660-018-0020. Public notice was mailed to all property owners within the City of La Grande and its Urban Growth Boundary (UGB) on December 18, 2023, at least 20-days in advance of the first evidentiary hearing in accordance with Land Development Code Ordinance 3266, Series 2023, Article 9.6, Section 9.6.001(A). All public hearing materials, including the Draft Decision Order, was published on the City of La Grande – Planning Division's webpage, which meets or exceeds the requirements to be made available to the public at least seven days before the first evidentiary hearing.

IV. Review Process and Appeals

Amendments to the Comprehensive Plan Ordinance is a legislative review process that is subject to the Planning Commission's and City Council's review and approval. The process requires the Planning Commission to first hold a public hearing to consider the proposed amendments and make a recommendation(s) to the City Council. The Planning Commission's recommendation(s) cannot be appealed. The City Council then holds a subsequent public hearing to consider the proposed amendments, along with the Planning Commission's recommendation(s). In total, the City Council holds at least two (2) public hearings to consider the proposed amendments, with public comments typically considered during the first public hearing. After the closing of the second public hearing, the City Council, the City of La Grande Community Development Director mails written notice of the decision to any parties entitled to such notice. Such decision can then be appealed to the Oregon Land Use Board of Appeals (LUBA) if a person with standing files a Notice of Intent to Appeal within twenty-one (21) days of the date the decision was mailed, or thirty (30) days from the date of Ordinance adoption, whichever is later.

Subsequent to the City Council's decision, the proposed amendments are forwarded to Union County for co-adoption and for implementation within the City of La Grande Urban Growth Boundary. This co-adoption goes before the Union County Planning Commission for a recommendation and subsequently to the Union County Board of Commissioners for adoption. A final decision of the Union County Board of Commissioners may also be appealed to the Oregon Land Use Board of Appeals (LUBA).

City of La Grande Decision Order Comprehensive Plan – Goal 9 Amendments File Number 01-CPA-24

Based on the analysis and Findings of Fact in this Decision Order, the proposed Goal 9 Comprehensive Plan amendment satisfies the requirements established in Land Development Code Ordinance 3266, Series 2023, Article 8.9, and are consistent with Oregon Administrative Rules (OAR) 660, Division 9.

On November 16, 2023, the Urban Renewal Advisory Commission (URAC) met to discuss the conclusions of the economic opportunities analysis and consider proposed amendments to the Goal 9, goals, objectives, and policies. By unanimous vote, the URAC recommended approval of the Goal 9 amendments, which includes the economic opportunities and analysis and revised/updated goals, policies and objectives.

On January 9, 2024, the Planning Commission met to consider the Goal 9 amendments, which includes the economic opportunities and analysis and revised/updated goals, policies and objectives; and, by unanimous vote recommended approval to the City Council.

Upon receiving the recommendation from the URAC and Planning Commission, the City Council has the following three options with respect to issuing a decision on the proposed Land Development Code Amendments:

- Option 1: Approve the proposed amendments as presented; or,
- Option 2: Approve the proposed amendments with modifications; or,
- Option 3: Deny the proposed amendments.

VI. General Facts and Overview

- The City of La Grande's last Goal 9 economic opportunities analysis was conducted in 2009. Since that time, La Grande has been fortunate in seeing a number of commercial projects come to fruition which have resulted in a significant decrease in available commercial sites for new development.
- 2. Significant projects over the past 10-15 years include the development of large commercial parcels along Island Avenue (Hwy 82), Mulholland Drive and May Lane to support new or expanding businesses such as Starbucks, Banner Bank, Napa Auto Parts, Commercial Tire, Hampton Inn Suites and Miller's Home Center. In addition to these, a number of smaller infill projects have also occurred throughout the City.
- **3.** As a result of these projects, the City's vacant commercial land inventory has been reduced to critical levels with a very limited supply of land available for both new business recruitment and the expansion of existing local businesses.
- **4.** To address the available land supply shortage, the City proactively decided in 2022, to move forward with a self-funded Goal 9 economic opportunities analysis to evaluate the City's existing commercial and industrial land inventory, to forecast the next 20-year economic growth and land need, and to update the Goal 9 Economic Development Chapter of the La Grande Comprehensive Plan.
- 5. In February, 2023, the City contracted with Points Consulting & Nexus Planning Services to conduct a Goal 9 economic opportunities analysis and buildable lands inventory (Goal 9 EOA).
- **6.** The Goal 9 EOA was completed per the methodology and requirements provided in OAR 660-009, and completed in October, 2023.
- 7. The conclusions of the 2023 Goal 9 EOA identifies La Grande having an employment growth in the range of 470 and 760 jobs over the next twenty-years (2023-2043), resulting in net job growth of +7.5% to +12%. Based solely on future employment growth, by 2043, La Grande

will require: 31 additional acres of industrial lands and 28 additional acres of commercial lands. Taking other qualitative factors into consideration, such as characteristics of parcel sizes and shapes, locations and geographic proximity to each other, site availability-willing sellers, and other factors, the Goal 9 EOA identifies a greater demand and need of +121 acres of industrial zoned land and +63 acres of commercially zoned land.

8. To ensure that different business types are accommodated, the Goal 9 EOA identifies land uses being divided according to appropriate zoning districts. *The identified 184 acres could result in between 48 and 88 additional lots spread across a variety of districts as follows:*

District Type	Acreage Range	Gross Acreage	High-End Lots	Low-End Lots
General Commercial (GC)	0.5 – 1	15.8	32	16
Interchange Commercial (IC) or Other Low- Intensity Commercial	1.3 - 2.2	47.4	38	22
Light Industrial (I-1)	4.5 - 7.5	48.3	11	6
Heavy Industrial (I-2)	20 – 50	66.4	3	1
Business Park (BP)	1.5 - 2.5	6.0	4	2
Grand Total		183.9	88	48

Required Lot Sizes for Additional Industrial & Commercial Lands

- **9.** Following the completion of the 2023 Goal 9 EOA, the City of La Grande Urban Renewal Advisory Commission met on November 16, 2023, to discuss and recommend updates to the Comprehensive Plan Goal 9 goals and policies to guide economic development efforts over the next twenty-years (2023-2043).
- Attached to this Decision Order: Exhibit A (Final) Goal 9: Economic Opportunities Analysis & Buildable Lands Inventory, prepared by *Points Consulting & Nexus Planning Services*, October 10, 2023.
- **11.** Attached to this Decision Order: Exhibit B Land Development Code Ordinance 3266, Series 2023, Article 8.9 Comprehensive Plan Document Amendment, Review Criteria and Findings.

EXHIBIT A

GOAL 9 ECONOMIC OPPORTUNITIES ANALYSIS & BUILDABLE LANDS INVENTORY

Red Strikethrough – W/ Track Changes are recommended for deletion. Blue Underline – Recommended added text.

Statewide Planning Goal 9 - Economic Development

I. GOAL AND POLICIES

The following goals, objectives, policies and recommendations have been formulated by the City to direct the community's economic development program during the next five to ten years.

A. GOALS

Goal 1 – To Create High Quality Family Wage Jobs

To promote industrial and commercial development that generates high quality family wage jobs and income for the community and creates sustainable and environmentally sound economic vitality.

<u>Goal 2 – To support economic development, strengthen key industries and promote workforce</u> <u>development</u>

<u>Work collaboratively with key employers</u> including but not limited to Eastern Oregon University, La Grande School District, and Grande Ronde Hospital for economic development activities to support and strengthen key industries, and workforce development.

Goal 2 – To Foster the Growth and Expansion of Eastern Oregon University

To support the university in its efforts to grow and target educational programs to the region and the state. Provide sites and other infrastructure to businesses seeking to partner with the university.

Goal 3 – To Promote Retail Development

To promote the development of the City as a Regional Shopping Center by providing a greater range of retail services for residents and visitors. As a Regional Center, allow residents to satisfy their shopping needs within the Community and provide a greater range of services for travelers on I-84.

Goal 4 – To Revitalize the Downtown

To revitalize the Central Business District by building on its historic character, expanding the mix of goods and services offered and creating public spaces and amenities.

Goal 5 – To Establish Sufficient Capacity for Commercial and Industrial Development

To amend the Urban Growth Boundary (UGB) and consider an Urban Reserve Area (URA) to provide for sufficient land to meet the City's long-term commercial and industrial economic development goals.

B. OBJECTIVES

- 1. To provide public improvements and infrastructure to support job-creating development. Provide planning and funding for public improvements including streets, utilities, telecommunications and other facilities in support of development that will create a range of types of family wage jobs for residents of La Grande.
- To provide appropriate sites for businesses creating family wage jobs. Assist in land assembly and infrastructure development for quality industrial districts and business parks to attract businesses that create family wage jobs. To manage the locations of the allowable uses to ensure that the land is properly utilized.
- 3. To coordinate the City's economic development program with the citizens of La Grande, communitybased organizations, Union County, <u>Union County Economic Development Corporation</u>, the <u>Union</u> <u>County</u> Chamber of Commerce, the Oregon Community and Economic Development Department

(OCEDD), Northeast Oregon Economic Development District (NEOEDD) RS1 and other local, regional, state and federal agencies.

- 4. To continue and enhance the City's economic development program with EOU as a means of attracting and retaining businesses.
- <u>45</u>. To provide public improvements to sites for retail development. To plan and develop infrastructure and public facilities to encourage retail and mixed-use projects.
- <u>56</u>. To diversify and strengthen the mix of economic activity in <u>the</u> City of La Grande and the surrounding region without diminishing the livability of the area.
- <u>6</u>7. To support and utilize regional and local partnerships for greater economic development opportunities.

C. POLICIES

General

- Policy 1. The City shall undertake specific activities to encourage the <u>retention and</u> growth of existing businesses, to encourage a diversity of businesses, and to attract new businesses to the community in industries that will provide local employment opportunities that are consistent with community needs and not detrimental to the quality of life in the community.
- Policy 2. The City shall undertake specific activities to encourage and support entrepreneurship as a key business development strategy.
- Policy 23. The City shall evaluate the suitability of a proposed industrial development according, but not limited, to the following factors: availability of labor force and materials, market locations, transportation and service needs, relationship to present economic base and similar considerations.
- Policy <u>34</u>. The City shall provide for adequate and convenient <u>multimodal aAccess including</u>, vehicle, public transit (via Community Connection of Oregon), <u>pedestrian</u>, and <u>and</u>-bicycle access, <u>as well</u> <u>asand</u> parking to accommodate customers and employees in commercial areas.
- Policy 45. The City shall require that business development occurs only after sufficient right-of-way, improvements, and special control of access points have been obtained to accommodate the added traffic generated.
- Policy <u>56</u>. The City shall ensure that public services will be planned for and made available to those areas designated and zoned for industrial and commercial uses.
- Policy 67. The City shall promote and encourage investment in communications infrastructure, <u>including</u> <u>broadband</u>, to provide opportunities for remote offices, home-based employment, and other communications-dependent employment.
- Policy 78. The City shall focus economic development efforts on the following existing industry clusters: Wood Products, Education, General Manufacturing, <u>sSmall-scale / Bboutique Mmanufacturing</u>. Health Care; <u>and</u> the following emerging/targeted clusters: Regional Retail<u>-,</u><u>-</u><u>Tourism</u>, <u>tTruck</u> <u>and rRail tTransportation</u>, <u>and Ddistribution</u>. <u>Truck and Rail Transportation & Warehousing; and</u> the following non-cluster opportunities: medical research and development, other medical services, suppliers, private firefighting, and tourism.
- Policy 8. The City shall take social, aesthetic, and environmental values into consideration when planning for commercial and industrial development.

Policy 9. The City shall work with regional organizations (e.g., Northeast Oregon Economic Development District (NEOEDD), the Union County Economic Development Corporation (UCEDC), the Northeast Oregon Alliance, the Northeast Oregon Business Development, Inc. (NOBD), and the Greater Eastern Oregon Development Corporation (GEODC), and local organizations (e.g., Union Commercial Club and Union United) to enhance its economic planning efforts.

Location of Uses

- Policy 10. The City shall encourage highway-oriented businesses to be located near intersections of major arterials.
- Policy 11. The City shall encourage the grouping of commercial uses in such a manner as will facilitate customer involvement from one store to another.
- Policy 12. The City shall locate commercial areas so as to provide good access between them and the trade area served.
- Policy 13. In order that residential areas may be free from industrial traffic, the City shall locate industrial areas with access provided primarily to and from major transportation routes which include arterial truck routes, highways, and railroad lines.
- Policy 14. The City shall require certain industrial uses generating heavy traffic, noise, smoke, or other nuisances to be located where it is feasible to provide a transition, with light industrial areas, commercial areas, or open space to adjoining land uses.
- Policy 15. The City shall encourage the separation of noise sensitive and noise-producing land uses; minimize noise impacts on surrounding properties and protect and maintain the quiet character of those areas of the community unaffected by major noise sources;, and locate, design, and buffer noise producing land uses to protect noise sensitive land uses.
- Policy 16. The City shall develop and maintain zoning regulations to ensure that commercial and industrial parking does not intrude into adjacent residential neighborhoods.
- Policy 17. The City shall encourage redevelopment of existing vacant and underutilized industrial and commercial lands rather than designating additional lands for these purposes whenever possible.

Commercial and Industrial Sites

Policy <u>1518</u>. The City shall market the availability of commercial, industrial, and business park sites to potential employers who provide family wage jobs. <u>Such marketing should include a description</u> and timeline for the required land use approvals.

Policy 16. The City or its urban renewal agency shall seek to aggregate and redevelop commercial parcels in the area bounded by Cove Avenue, North Albany Street, East R Avenue, and the Grande Ronde Ditch for commercial uses.

- Policy <u>1719</u>. Where areas have been planned for large industrial sites, zoning regulations shall be developed and maintained to keep those sites intact. Such sites shall not be further divided except to create planned industrial parks or <u>development</u> that supports a specific industry.
- Policy <u>1820</u>. The City shall protect lots with existing areas of two and one half (2½) acres or more in commercial and industrial zones by requiring approval of a Master Plan to govern proposed uses, development patterns, and parcel sizes, along with subdivisions, partitions, and property line adjustments. The Master Plan shall be used to <u>guide growth and maximize the long-term potential</u> for commercial and industrial employment in accordance with this Goal 9 <u>Cehapter</u>.

- Policy <u>1921</u>. <u>The City shall identifyCity has identified</u> areas <u>where in which</u> large lot lands are to be located. <u>The, the</u> City shall develop <u>limited use overlays and</u> specific criteria to protect large sites from any partitioning or <u>from</u> development <u>activity activities</u> that would inhibit the availability of these lands for <u>future</u> large industrial users. <u>in the future</u>
- Policy 22. To prevent decline in existing commercial and industrial areas, the City shall encourage, facilitate, and assist in the redevelopment of existing vacant and underutilized industrial and commercial lands in a manner that meets current standards rather than designating additional lands for these purposes whenever possible.

Planning for Future Growth

- Policy <u>2023</u>. The City shall identify land that will provide for <u>the</u> expansion of existing businesses and/or attract new businesses and shall reserve that land for future industrial development that is consistent with community needs and goals and not <u>be</u> detrimental to the quality of life in the area.
- Policy <u>2124</u>. The City shall ensure that space for industries is reasonably scaled to the anticipated demand and need.

Policy 225:. The City shall prioritize when possible the redevelopment of existing commercial lands to maximize infrastructure efficiencies and preserve capacity for larger parcels.

- Policy <u>2226</u>. The City shall maintain at least a ten (10) year supply of vacant serviceable land in a range of parcel sizes within the Urban Growth Boundary (UGB) to accommodate new employers and the growth of existing employers.
- Policy 23. The City should consider establishing Urban Reserve Areas (URAs) adjacent to the UGB to identify the location of future Commercial and Industrial lands that the City will likely include in future UGB expansions. The establishment of URAs would promote the long range planning of public utilities and services. The City of La Grande shall coordinate with Union County regarding the designation of URAs adjacent to the UGB for Heavy and Medium Industrial uses.
- Policy 2427. <u>A Portion of t</u>The land areas to be added to the UGB and/or designated as Urban Reserve Areas (URAs) in the future (see Exhibit 2) shall include a limited use overlay and be reserved for businesses which demonstrate an actual need for medium to large sites of approximately 25 to 100 acres or larger per business or development. The objective of this policy shall be to maximize the long term potential for commercial and industrial employment in accordance with this Goal 9 chapter and shall provide for the maximum use of the parcels, yet be consistent with all other applicable requirements of the law.

Downtown

- Policy <u>2528</u>. The City shall encourage Central Business District retail and service uses to remain concentrated and consolidated rather than geographically expanded.
- Policy <u>2629</u>. In order to encourage residents to live within close proximity to their place of work, the City shall <u>encourage mixed use development to provide opportunities for commercial, entertainment, professional, cultural, public, and residential activities</u><u>support and promote mixed-use</u> development in the Central Business, General Commercial and Residential-Professional zones.
- Policy <u>2730</u>. Residential development; i.e., residential units, shall be supported and encouraged on the second and higher floors in the Central Business and <u>Ggeneral eCommercial</u> Zones. Residential uses shall also be permitted on the main and higher floors as identified in the "Residential Overlay"

Zone Map", in an area of the GC General Commercial Zone, provided that the ground floor store front is used for retail or other commercial purposes.

- Policy <u>2831</u>. The City shall support new commercial development along alleys in the downtown.
- Policy <u>2932</u>. The City shall support <u>enhancement</u>, the enhancement, adaptive reuse, and preservation of the existing Historic District in the downtown in order to help restore and protect historic buildings and create a sense of pride among property owners.

D. RECOMMENDATIONS

The City shall consider the following development standards:

- A. Separate noise sensitive and noise-producing land uses; minimize noise impacts on surrounding properties and protect and maintain the quiet character of those areas of the community unaffected by major noise sources, and locate, design and buffer noise producing land uses to protect noise sensitive land uses.
- B. Regulate the type and intensity of land uses within areas subject to natural disasters and hazards.
- C. Require that all development along arterials and major collectors be preceded by and consistent with an approved Master Plan.
- D. A detailed traffic analysis may be required by the City to accompany a Master Plan, when a Master Plan is required, which finds that existing streets and intersections both on and off-site will accommodate the projected traffic increases, or; necessary improvements can be constructed which are in conformance with the Comprehensive Plan Transportation Map.
- E. Commercial and industrial parking shall not intrude into adjacent residential neighborhoods.
- F. When a Master Plan is required, incorporate into the Master Plan the following:
 - Provide the full range of required public facilities and services and pay commensurate system development charges;
 - Mitigate adverse impacts such as noise, traffic and visual aesthetics, on adjacent land uses through methods such as buffering, screening, parking controls, height, bulk and scale limits;
 - Participate in the development of a street system which provides efficient <u>multi modal</u> connection to higher order streets and to other activity centers;
 - Develop transit opportunities appropriate to the scale and character of the project;
 - Provide for a safe and convenient pedestrian and bicycle circulation system to and within the development;
 - Provide adequate, but not excessive parking for customers and employees; and,
 - Preserve natural resources and provide required open space.

G. When a Master Plan is required, require that the Master Plan show:

- Projects at full development including identification of all phases;
- The locational, design and transportation relationships of proposed development with the rest of the business district and with surrounding land uses;
- Measures necessary to mitigate adverse impacts on the transportation system and on adjacent land uses; and,
- Design compatibility with surrounding land uses in regard to elements such as scale, bulk, materials, colors and landscaping.
- H. Support <u>Encourage</u> redevelopment of existing vacant and underutilized industrial and commercial lands rather than designating additional lands for these purposes whenever possible.

- M. To prevent decline in existing commercial areas, the City shall explore opportunities to facilitate and assist in the redevelopment of existing commercial areas, in a manner that meets current standards.
- I. Require all commercial and manufacturing operations, except those approved as a temporary use, including warehousing and storage, to be conducted either within enclosed buildings or screened from public view.
- J. Allow <u>Encourage</u> mixed use development to provide opportunities for commercial, entertainment, professional, cultural, public, and residential activities.
- K. Maximize the number of jobs per acre by utilizing the land resource in an efficient and functional manner.
- L. Industrial and commercial development adjacent to rail lines shall be designed and constructed in a way that does not preclude the future use of the rail facility.
- M. Given the community's intention to<u>To</u> prevent decline in existing commercial areas, the City shall explore opportunities to facilitate and assist in the redevelopment of existing commercial areas, in a manner that meets current standards.
- N. The City shall develop standards in the Land Development Code to encourage or require with development or redevelopment, the consolidation of vehicle accesses on arterial streets and major collectors, where appropriate and practical.



Points Consulting PO Box 8487 409 S. Jackson St., Suite 201 Moscow, Idaho 83843 208-596-5809 points-consulting.com

Goal 9: Economic Opportunities Analysis & Buildable Lands Inventory





For: La Grande, Oregon From: Points Consulting & Nexus Planning Services

Date: October 10th, 2023

This Project is funded by Oregon general fund dollars through the Department of Land Conservation and Development. The contents of this document do not necessarily reflect the views or policies of the State of Oregon.





Contents

1. Executive Summary & Recommendations	1
Report Introduction	3
2. Land Usage & Supply Assessment	5
3. Socioeconomic Conditions	14
National Economic Overview	14
Political & Regulatory Landscape	
Regional Economic Overview	
Union County & La Grande Socioeconomic Trends	25
Employment, Earnings, and Establishment Trends	
Commuter & Transportation Data	
4. Employment Forecast & Future Land Use Needs	41
Employment Forecast	41
Employment Lands Forecast	43
Future Land Use Conclusions	
5. Community Engagement Summary	47
6. Economic Opportunities Assessment	
Economic Development Opportunities	
Land Availability Limitations	52
Recommendations for Economic Development Enhancements	53
Appendix A: Supplementary Data	54
Appendix B: Zoning Code Definitions	
Appendix C: Parcel Details for Redevelopable and Vacant Lands	62
Appendix D: Full Size Maps of La Grande Vacant and Redevelopable Lands	64



1. Executive Summary & Recommendations

Through analysis of past employment trends, review of community and economic development plans, and discussions with community members, the consulting team forecasts healthy employment growth for La Grande over the next 20-years (2023-2043). We anticipate *employment growth in the range of* **470** and **760** jobs over the next twenty-years, resulting in net job growth of +7.5% to +12%.

DLCD guidance emphasizes the importance of responsible and efficient land-use within existing Urban Growth Boundaries (UGB) to prevent urban sprawl and deterioration of agricultural lands. With respect to those aims, both policy and economic conditions will nudge real estate developers toward in-fill and redevelopment over the next two decades. It is also clear that *La Grande will need to undergo a UGB expansion and/or reconfiguration of the existing lands within the UGB via the Goal 14 process*. Not doing this could stifle economic growth within the community. The forecasted employment lands shortage is determined based on expected growth in both commercial and industrial land-use sectors. Additionally, despite the existence of lands in the UGB, the City has lost numerous economic development opportunities over the past several years, pointing to a combination of issues including property ownership, zoning, and suitability or parcel sizes and locations. Based solely on future *employment growth, we forecast that by 2043 La Grande will require: 31 additional acres of industrial lands and 28 additional acres of commercial lands.*

Beyond the gross acreage of existing inventory, the characteristics of existing parcels must also be noted. On the *industrial side, though there are 45 tax lots available for development, there are just three lots greater than 20-acres*. Each of these larger parcels have been infeasible to develop due to preferences of private landowners. Except for cases of low-impact cottage manufacturing, industrial businesses require between 20-50 acres (and sometimes more). The existing lots that are available are generally not in close geographic proximity to each other and are not held by a common owner, so collapsing them into larger lots is not feasible.

On the *commercial side, of the 44 parcels available, just one is larger than 10-acres and 14 are between one and ten acres*. Commercial development can often occur on a much tighter scale than industrial development. That said, certain commercial businesses that would be a good fit for the City would not be able to develop in one-acre lots including businesses such as truck stops, hotels and bigbox stores. The one remaining area of town with some capacity for medium scale commercial development includes the series of parcels on Mulholland Drive near the intersection of Highway 82 and 1-84.



After accounting for the qualitative factors noted above, however, the City would be best served **by adding at least another 90-acres of industrial land and 35-acres of commercial land to "catch up" to undersupply** and compensate for existing lands in the UGB that have proven to be effectively unusable for private sector development. Including these quantities and the forecasted demand by 2043, therefore, we anticipate the demand for industrial and commercial lands by 2043 to be: **+121 acres of industrial land (or a 20% increase in gross industrial lands above existing inventory), and +63 acres of commercial land (a 14% increase).**

To ensure that different business types are accommodated, land use will need to be divided according to appropriate zoning districts. *The recommended 184 acres could result in between 48 and 88 additional lots spread across a variety of districts.* Based on projected employment growth, the City's Land Use Codes, and current industry expectations, PC recommends the following distributions according to districts. Note that although I-2 receives the highest share of gross acreage it would only result in between one and three new lots.

District Type	Acreage Range	Gross Acreage	High-End Lots	Low-End Lots
General Commercial (GC)	0.5 – 1	15.8	32	16
Interchange Commercial (IC) or Other Low-Intensity Commercial	1.3 - 2.2	47.4	38	22
Light Industrial (I-1)	4.5 - 7.5	48.3	11	6
Heavy Industrial (I-2)	20 – 50	66.4	3	1
Business Park (BP)	1.5 - 2.5	6.0	4	2
Grand Total		183.9	88	48

Table 1: Required Lot Sizes for Additional Industrial & Commercial Lands



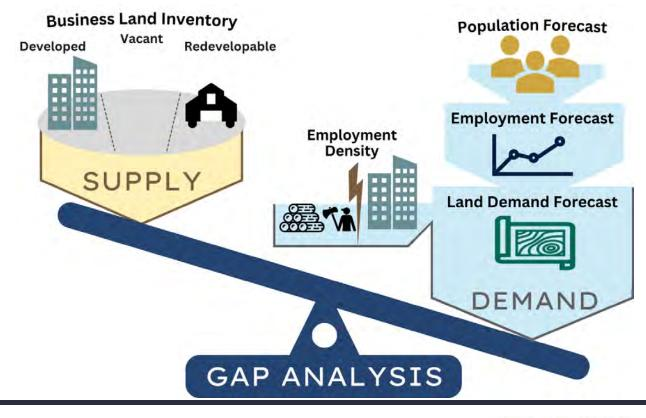
Report Introduction

The City of La Grande hired Points Consulting (PC) and Nexus Planning Services (NPS) to develop an Economic Development and Employment Land Assessment for La Grande. The combined efforts of this project are intended to fulfill the Department of Land Conservation and Development's (DLCD) Goal 9 requirement that cities have an inventory of employment lands available to realize economic growth opportunities. This report is organized by topic:

- I. Executive Summary & Report Introduction
- II. Land Usage & Supply Assessment
- III. Socioeconomic Conditions
- IV. Employment Forecast & Future Land Use Needs
- V. Community Engagement Summary
- VI. Economic Opportunities Assessment
- Appendices

Goal 9 Process

The Goal 9 Economic Opportunities Assessment framework is a multi-stage process that accounts for both supply side and demand side estimations, and a forecast for future land-use demand based on those calculations. The diagram below explains the various steps involved in this process. These details will be sketched out in further detail in Chapters 4 and 6, but an introductory explanation is helpful grounding for reading this report.





In its most basic terms, the Goal 9 process accounts for supply and demand of land over the next twenty years (2023-2043):

- Supply: the availability of "employment lands" zoned as commercial and industrial in the La Grande Urban Growth Boundary (UGB).
- Demand: land expected to be utilized in the La Grande UGB based on an industry specific employment forecast, which accounts for population growth, employment growth, and employment density by industry.
- Gap analysis: putting together existing supply and forecasted demand yields the solution of whether La Grande will have an appropriate amount of land available to not stifle economic growth in the next 20-years.



2. Land Usage & Supply Assessment

One of the fundamental objectives of the Goal 9 process is to identify the gap between supply and demand for employment lands within the region. The availability of employment lands is underpinned by how land is zoned within the community. Our purpose in this report is to present a holistic picture of land supply and demand, and to forecast conditions for the next 20-years. La Grande, through a process outlined in Oregon's Administrative Rules, may determine whether and how changes to land use policy and UGB boundaries are justifiable based on this explanation.

Methodology

As a starting point, our team has presented the underlying zoning and land quantities for employment lands within La Grande. This includes the entire supply of industrially and commercially zoned lands. A list and map of lands zoned for commercial and industrial use can be found on the City's online map and website.¹

Next, our team considered environmental and other development constraints on the city's industrial and commercially zoned parcels. Development constraints are defined by Oregon's Administrative Rules to include "wetlands, habitat areas, environmental contamination, topography, cultural resources, infrastructure deficiencies, parcel fragmentation, natural hazard areas, ownership patterns, and other suitability and availability criteria in order to determine the readiness of the current land supply for industrial, and other employment development." (See OAR 660-009-0005)

Following the assessment of existing constraints, the team then extrapolated the number and location of vacant and redevelopable parcels (with their acreage) for employment lands according to zoning classifications.

Pursuant to the definitions found in OAR 660-009-0005, vacant lands are considered those lands greater than "one half-acre not currently containing permanent buildings or improvement" and those "equal to or larger than five acres where less than one half-acre is occupied by permanent buildings or improvements."

The City has remained consistent with Union County in its count of redevelopable employment lands. Both La Grande and Union County have defined redevelopable employment lands as those properties where the real market value (RMV) improvements are equal to or less than 40% of total RMV for the entire property (inclusive of land and improvement value). This results in narrowing the number of lands available for commercial and industrial use.

¹<u>https://cityoflagrande.maps.arcgis.com/apps/webappviewer/index.html?id=7ccb75d85bc74111a849979be8c189</u> 07



Maps

Figure 1 shows a map of the employment zones in La Grande: the commercial and industrial areas, separated into their various districts. The industrial zones are Light Industrial (I-1), Heavy Industrial (I-2), and Business Park (BP). The commercial zones are Central Business (CB), General Commercial (GC), Interchange Commercial (IC), Residential Professional (R-P), Medical Services (MS), and Public Facilities (PF).

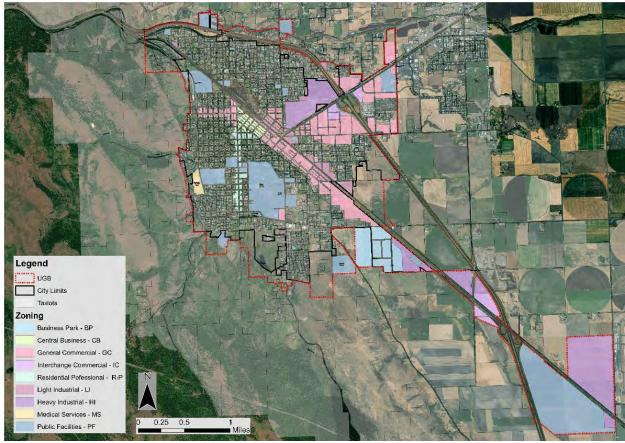


Figure 1: City of La Grande, Employment Lands Zoning

Source: Nexus Planning Services using map layers from La Grande GIS, 2023



Figure 2 shows the constraints to land development in La Grande, such as physical or geographic obstacles. Constrained land is not a part of the employment lands inventory, so determining the constraints is crucial to establishing the supply of employment lands.

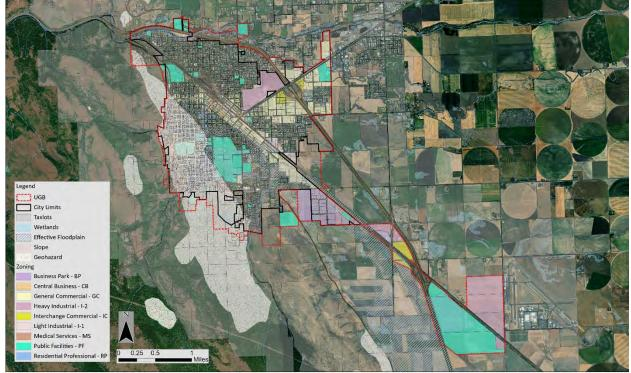


Figure 2: City of La Grande, Employment Lands Constraints

Source: Nexus Planning Services using map layers from La Grande GIS, 2023

Taking constraints into account, Figures 3-7 show the vacant and redevelopable commercial, and industrially zoned lands in La Grande.





Figure 3: City of La Grande Employment Lands Inventory, All Employment Zones

....

Source: Nexus Planning Services using map layers from La Grande GIS, 2023

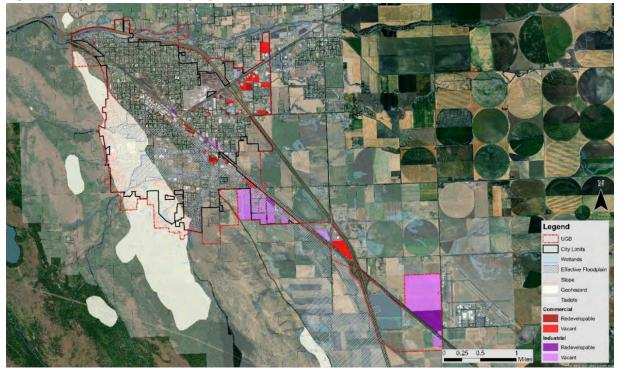


Figure 4: City of La Grande Employment Lands Inventory, Commercial/Industrial

Source: Nexus Planning Services using map layers from La Grande GIS, 2023



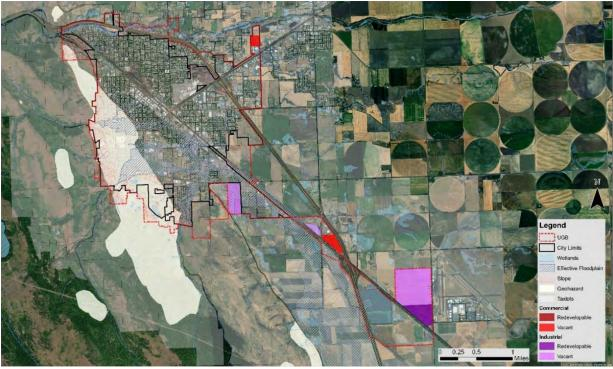


Figure 5: City of La Grande Employment Lands Inventory, Large Lots (>10 Acres)

Source: Nexus Planning Services using map layers from La Grande GIS, 2023

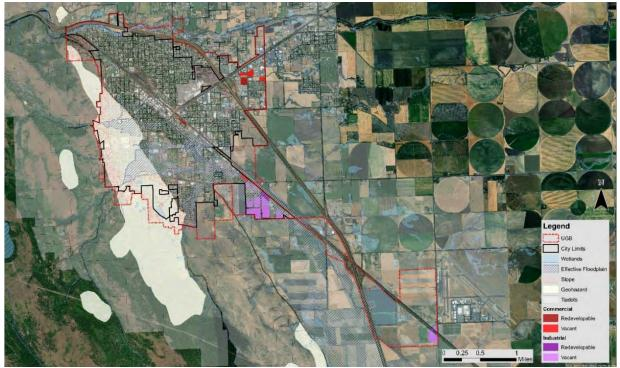


Figure 6: City of La Grande Employment Lands Inventory, Medium Lots (2-10 Acres)

Source: Nexus Planning Services using map layers from La Grande GIS, 2023





Figure 7: City of La Grande Employment Lands Inventory, Small Lots (1-2 Acres)

Source: Nexus Planning Services using map layers from La Grande GIS, 2023



Employment Lands Inventory

An inventory of the total employment lands in La Grande has been calculated relying on a combination of Union County Assessor's Tax Lot data and city-specific GIS data for zoning and development constraints. Analysis conducted by NPS shows that there is a total of 417 acres of commercial land and 460 acres of industrial lands (including developed, redevelopable, and vacant parcels) in La Grande.

As a starting point, our team has presented the underlying zoning and land quantities for employment lands within La Grande. We have also extrapolated from these maps the number of vacant and redevelopable parcels with their acreage for employment lands according to zoning.² Next, our team considered environmental and other constraints on industrial and commercially zoned parcels. This results in narrowing the number of lands available for commercial and industrial use.

Table 2: Total Supply of Available Commercial & Industrial Lands in La Grande

	Rede	evelopable	Vac	ant
Zone	Lots	Acres	Lots	Acres
Commercial	17	13.3	27	38.9
Industrial	10	38.4	35	224.3
Total	26	51.7	62	263.2

Source: Nexus Planning Services using map layers from La Grande GIS, 2023

Table 3: Total Developed Commercial and Industrial Lands in La Grande

Zone	Lots	Acres
Commercial Developed	798	365.1
Industrial Developed	115	196.9
Total	913	562.0

Source: Nexus Planning Services using map layers from La Grande GIS, 2023

Table 4: Total Developed Commercial and Industrial Lands in La Grande by Zone

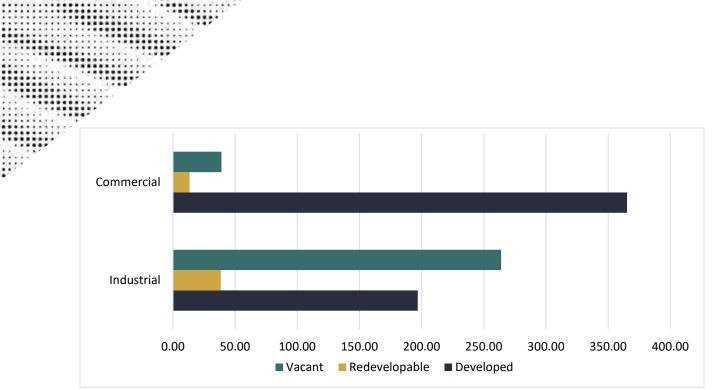
Zone	Lots	Acres
Commercial	798	365.1
Central Business (CB)	111	13.2
General Commercial (GC)	519	279.1
Interchange Commercial (IC)	27	22.5
Medical Services (MS)	14	15.6
Residential Professional (R-P)	127	34.7
Industrial	115	196.9
Business Park (BP)	7	10.5
Light Industrial (I-1)	90	45.5
Heavy Industrial (I-2)	18	140.8
Total	913	562.0

Source: Nexus Planning Services using map layers from La Grande GIS, 2023

Figure 8: Acres of Vacant, Redevelopable, and Developed Land in La Grande

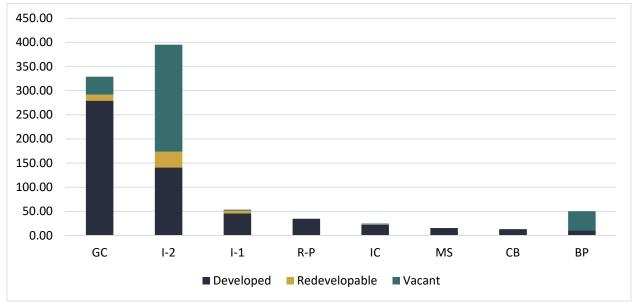
² For reference, Appendix B provides details on the types of businesses permitted by right and by conditional use for each district.

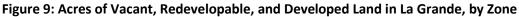




Source: Nexus Planning Services using map layers from La Grande GIS, 2023

Figure 9 details the data shown in Figure 8 by breaking commercial and industrial acres into their respective zoning districts. More information on allowable uses and density standards for the zoning districts is located in Appendix B.





Source: Nexus Planning Services using map layers from La Grande GIS, 2023



Parcel Sizes

The following figures show the number of vacant and redevelopable employment lots by lot size. As Figure 10 shows, most of the unconstrained vacant land in La Grande is found in lots two acres or smaller. There are eleven lots in the two to ten acres range and four lots above ten acres. La Grande does have two lots that are between 75 and 120 acres, both industrial. These particular lots come with other development challenges that are addressed in Chapter 6: Economic Opportunities Assessment.

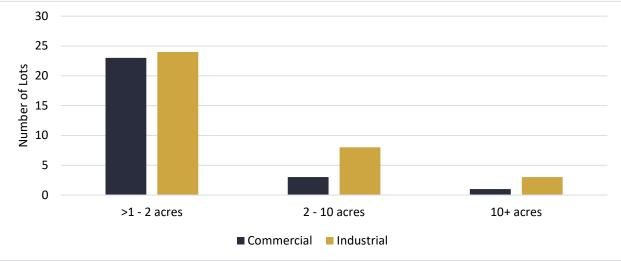


Figure 10: Number of Vacant Lots in La Grande, by Size

Source: Nexus Planning Services using data from La Grande GIS, 2023

Redevelopable lots are similarly small, but to an even greater extent. All redevelopable lots in La Grande are two acres or less, with the exception of one commercial lot that is between two and ten acres, and one industrial lot that is over ten acres.

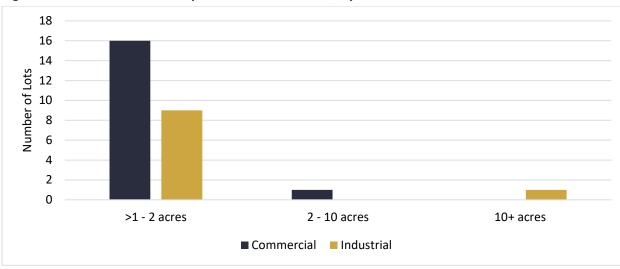


Figure 11: Number of Redevelopable Lots in La Grande, by Size

Source: Nexus Planning Services using data from La Grande GIS, 2023



3. Socioeconomic Conditions

Per requirements of the DLCD's Goal 9 framework, the consulting team first addresses the broadest level economic trends affecting the United States and, to some extent, international issues. From there we approach unique aspects to the State of Oregon and finally to La Grande. At certain points we also touch on relevant trends in other neighboring counties in Eastern Oregon (Baker, Grant, Harney, Malheur, Morrow, Umatilla, and Wallowa). At each stage, our focus shifts to particular factors affecting competitiveness and economic opportunities in La Grande.

National Economic Overview

Labor Force Participation, Employment & Unemployment

Employment at the national level saw a steady incline from 2010 until 2020, where it experienced a steep decrease due COVID-induced stay-at-home orders. There was a loss of 9.4 million non-farm jobs in 2020, with the largest impact occurring in industries that necessitate in-person interaction, especially tourism and hospitality.³ The recovery for the overall employment level was swift, however, with certain industries reaching and even exceeding their pre-pandemic levels in 2021.

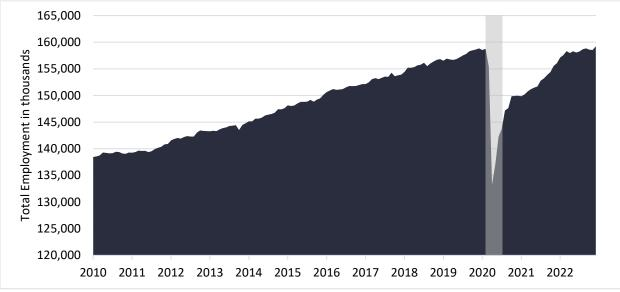


Figure 12: National Civilian Employment, 2010-2022

Source: US Bureau of Labor Statistics

The story for national labor force participation is different, having declined slightly since 2010 (see Figure 13). This decline can partly be explained by a shift in demographics. A larger share of Americans are now reaching retirement age, which means that older workers make up a larger share of the

https://www.bls.gov/opub/mlr/2021/article/covid-19-ends-longest-employment-expansion-in-ces-history.htm



³ "COVID-19 ends longest employment recovery and expansion in CES history, causing unprecedented job losses in 2020", Bureau of Labor Statistics.

population than they did before.⁴ As these workers gradually leave the labor force, the labor force participation rate shrinks. Though workers aged 25-54 have a high labor force participation rate, it has not been enough to offset the negative effects inflicted by COVID, given it continues to hover below pre-pandemic levels. The trend for the unemployment rate, however, is more positive at the national level, showing a steady decline since 2010 and strong post-COVID recovery — reaching pre-pandemic levels in 2022.⁵





Source. OS Bureau of Labor Statistics, 2022

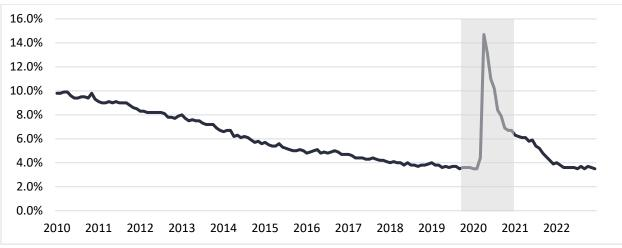


Figure 14: National Unemployment Rate, Seasonally Adjusted, 2010-2022

Source: US Bureau of Labor Statistics, 2022

⁵ "The Employment Situation in July", The White House, 2022. <u>https://www.whitehouse.gov/cea/written-materials/2022/08/05/the-employment-situation-in-july-2/</u>



⁴ Kreuger, "Where have all the workers gone? An inquiry into the decline of the US labor force participation rate", 2017.

Inflation

Inflation is always a factor in the national and international economy, but it is currently playing an outsized role in economic behaviors and expectations. It is important to first define what inflation consists of and the ways it may affect the economy. Inflation is a general increase in the overall price of goods and services in the economy.⁶ A more colloquial definition is "too many dollars chasing too few goods." Rises in the inflation rate can be spurred on by the Federal Reserve (the Fed) setting interest rates that are too low or by increasing the money supply too rapidly. Other factors may also apply an upward pressure on prices, such as demand exceeding supply for certain goods, or an increase in the costs of production, such as those associated with supply chain interruptions.

There are various versions of inflation which are used by economists and journalists alike. Without getting too far into the details on these various metrics, as of April 2023, 12-month change inflation is 4.9% using the Consumer Price Index (CPI), and 4.4% using Personal Consumption Expenditures (PCE).⁷ The Fed is actively managing inflation with adjustments to the federal funds rate. In May 2023, the Fed announced that they were raising the federal funds rate from 5% to 5.25%. At the same time, they also raised the primary credit rate (discount rate) from 5% to 5.25%.⁸ All told, the Fed anticipates inflation being several points above average for the majority of 2023. If they achieve their aims, however, they anticipate bringing inflation back to the traditional sub-3.0% level by 2024.

These factors are particularly important for residents of Union County, which tends to be lower income than other areas of the state. Lower-income households are more affected by inflation simply because they spend a higher proportion of their income on consumption (as opposed to investment or savings). The longer-term inflation anticipated by the Fed will put a damper on investment and spending in Union County, which most economists expect to be lifted by 2024.

International Issues & Supply Chain

While supply chain and international issues can seem far afield, global, and national economic problems do affect day-to-day life in La Grande. Supply chain issues can cause higher costs, which are passed on to customers. Furthermore, industries like manufacturing suffer when international exports become more expensive. As such, these issues warrant mention in this report.

Towards the end of 2019 and into 2020, the U.S. struggled in trade due to unprecedented social restrictions, changes or losses in the workforce, and disruptions in the supply chain that created a worldwide recession with hindered trade flows. U.S. imports at this time dropped from \$3 trillion to \$2.9 trillion, and exports fell from \$2.5 trillion to \$2.4 trillion. As shown in Figure 15, there was a major decline seen in the second quarter of 2020. Imports fell to \$2.3 trillion, and exports to \$1.8 trillion. This was the largest drop on record of exports in the U.S., which lead to the highest trade deficit in the last

⁸ The Federal Reserve, "Minutes of the Board's discount rate meetings from April 10 through May 3, 2023", <u>https://www.federalreserve.gov/newsevents/pressreleases/files/monetary20230530a1.pdf</u>



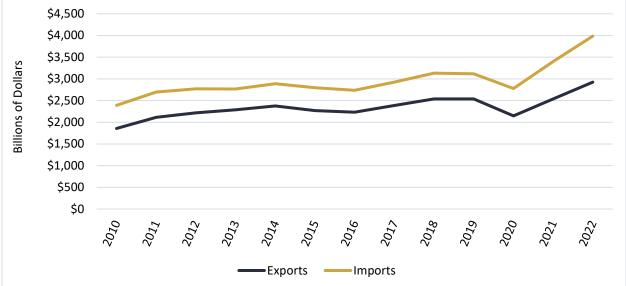
⁶ The Federal Reserve, "What is inflation and how does the Federal Reserve evaluate changes in the rate of inflation?" <u>https://www.federalreserve.gov/faqs/economy_14419.htm</u>

⁷ CPI uses a "basket of goods" approach which is more subject to price spikes. Arguably the PCE method is more accurate when projecting specific households' budgets as it permits the possibility substitutionary goods to manage household cost increase.

12 years. Going into 2021, both imports and exports are rising exponentially, and surpassing 2019 numbers by the second quarter.

U.S. imports and exports can be impacted positively or negatively when the dollar's exchange rate increases or decreases. Some examples of this may be how imports become more expensive, or how exports become less expensive to other countries when the dollar's exchange rate decreases. The dollar's exchange rate decreases when the U.S. experiences inflation. Currently, the U.S. is experiencing inflation as the CPI is 4.9% higher now than it was a year ago, which is a few percentage points higher than the Federal Reserve's target rate. The exchange rate is how much one country's currency is worth relative to another country's currency. Inflation in the U.S. impacts how much the dollar is worth relative to other countries' currencies by making the dollar less valuable. Inflation has caused the dollar's exchange rate to decrease, directly impacting imports by making them more expensive. The U.S. must spend more in order to export goods from other countries. Inflation levels above the Federal Reserve's target rate are likely to persist into 2024 at least, due to the Federal Reserve's commitment to gradual interest rate increases to avoid recession.





Source: U.S. Bureau of Economic Analysis

When exchange rates increase or decrease, specific industries will be impacted, such as manufacturing and retail trade. The largest industry of employment for Union County is health care & social assistance, followed by manufacturing and retail trade. Both manufacturing and retail trade will be negatively impacted by the change in the dollar's exchange rate. The dollar is becoming less valuable, thus importing will become more expensive for firms to purchase needed components from other countries. Due to the changes in the exchange rate, consumers in Union County will likely be impacted by experiencing higher prices from firms, in industries such as manufacturing and retail trade.



In more recent times, there have been positive improvements to ongoing supply chain challenges, such as progress in available freight capacity, decline in freight costs, softening in commodity prices, stabilized port operations, and container costs that are catching up to pre-pandemic levels. However, challenges are ongoing such as some seen in China with the rise of COVID-19 cases causing manufacturing plants to be temporarily shut down, and the continuing demand of crude oil.⁹ Issues with crude oil are also seen between The European Union and Russia, who are anticipated to ban crude imports to Russia in retaliation to the invasion of Ukraine (2022-present, as of mid-2023). The United States, along with the London Metal Exchange (LME), are still in process of evaluating the ban on Russian aluminum, which has significant impacts on global prices and availability. The U.S.'s East and Gulf Coast ports have recently expanded their lead in terms of share over the West Coast, which has been highly impacted by the decline in container imports from China. The West Coast ports' share of imports have dropped to 36.4% from the previous 37.0%.¹⁰ Global supply chain issues such as these, though seemingly remote from La Grande, nevertheless exert an influence on employment and earnings in the area.

Recession Expectations

The COVID-19 pandemic and the associated safety measures taken to help prevent the spread of the virus caused a severe reduction in economic activity in 2020 and 2021. In consequence, a combination of supply chain issues, economic relief measures, and pent-up consumer demand spurred inflation rates that have since hit 40-year highs in 2022.¹¹ This, in turn, has led the Fed to raise interest rates and to sustain those hikes — raising rates seven times in 2022. As of June 1, rates have been raised three times in 2023. Many economists anticipate a mild recession to begin later in 2023. In February 2023, the National Association for Business Economics released a survey for economists regarding their recession expectations, and the majority of respondents envisioned a recession sometime in 2023. The survey shows that 21% of respondents predict that recession to begin in the July-September quarter. However, economic indicators such as inflation, the labor market, and interest rates are all sending different signals, causing opinions to range from recession to robust growth in the economy. Historically, the Federal Reserve has never managed to avoid recession when raising interest rates, as it has continued to do through May of 2023.¹²

Political & Regulatory Landscape

Land Use & DLCD Priorities

The DLCD Land Use Planning has established 19 main planning goals for the State of Oregon. Each of the 19 goals address the process of local land use planning, steer the State's resource prevention, provides

¹² CBS News, "U.S. recession expected to start later than previously predicted," <u>https://www.cbsnews.com/news/us-recession-nabe-forecast-survey-business-economists-push-back/</u>



⁹ Krimil, "Updated 11.22.2022 - Impacts on Global Supply Chain Logistics," Border States News, November 21, 2022, <u>https://content.borderstates.com/news/coronavirus-impacts-on-global-supply-chain/</u>.

¹⁰ Schuler, Mike. "Falling U.S. Container Imports from China Hit West Coast Ports in October -Report." Captain, November 7, 2022. <u>https://gcaptain.com/falling-u-s-imports-from-china-hits-west-coast-container-ports-in-october-report/</u>.

¹¹ Alyssa Fowers, "What is causing inflation: The factors driving prices high each month", The Washington Post, 2022. <u>https://www.washingtonpost.com/business/2022/07/26/inflation-causes/</u>

guidance in urban development, and directs cities and counties that may need to plan for coastal assets. All of which are addressed through local comprehensive plans and reports and must be consistent with the outlined Planning Goals. Implementation of zoning code changes and adoptions must be consistent with each as well. Cities and counties are obliged to submit land use assessments to the DLCD.

Specific goals such as Goal 3 (Agricultural Lands), Goal 4 (Forest Lands), Goal 9 (Economic Development), Goal 14 (Urbanization) narrow in on specific land types, current use, potential use, and future strategies and targets for each.

Regional Economic Overview

Trends in Employment, Income and Business Establishments

While growth in employment in Union County is the lowest of all areas of comparison, it has increased over the past decade. Union County has not shown negative growth in employment since 2013, despite the pandemic dip in 2020. Furthermore, 2021 showed a promising return towards pre-pandemic trends.

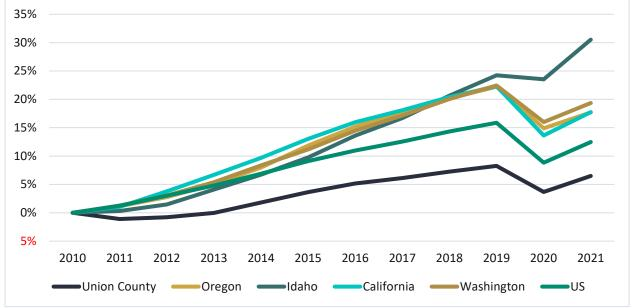


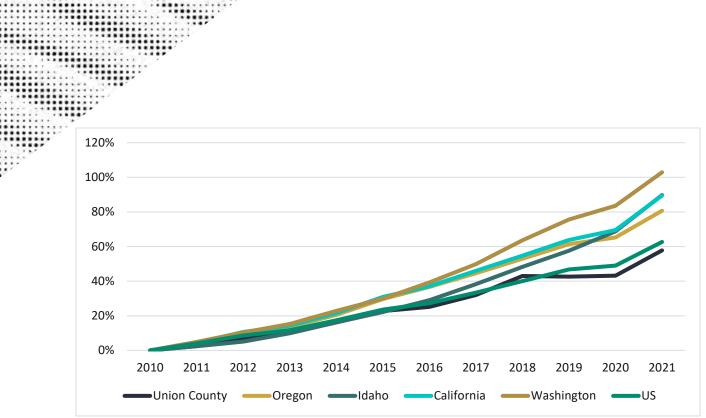
Figure 16: Cumulative Growth in Employment, 2010-2021

Source: US Bureau of Labor Statistics, Quarterly Census of Employment and Wages, 2021

Wage growth trends in Union County are comparable to those of the US. Given its more rural location, it is not surprising that the County has a lower growth rate for wages than the rest of the state.

Figure 17: Cumulative Growth in Wages, 2010-2021





Source: US Bureau of Labor Statistics, Quarterly Census of Employment and Wages, 2021

The growth in establishments—meaning physical locations such as stores, factories, and offices—tells a different story. Not only does Union County keep pace with US trends, but it also exceeds certain areas in growth. Furthermore, 2020 did not see a significant decrease in growth of establishments.

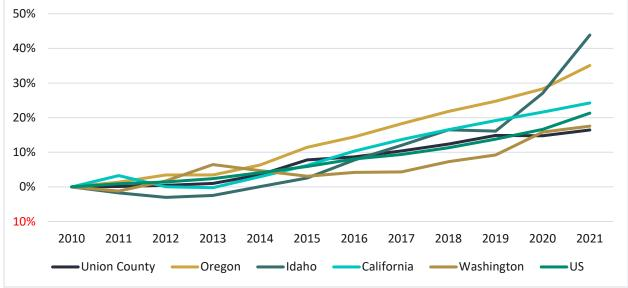


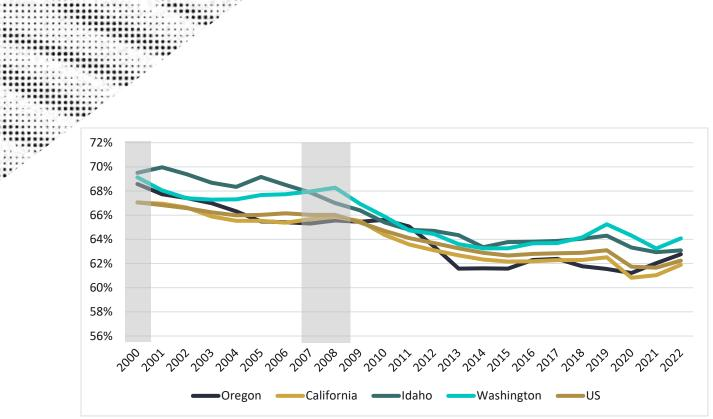
Figure 18: Cumulative Growth in Establishments, 2010-2021

Source: US Bureau of Labor Statistics, Quarterly Census of Employment and Wages, 2021

Labor force participation has been on a decline across the Unites States for over twenty years now. Oregon has been hit harder than some other states, with over a 5% decrease in the past twenty years.

Figure 19: Labor Force Participation over Time, 2000-2022





Source: Bureau of Labor Statistics, 2022

The unemployment rate has been more turbulent. Typically, unemployment rates spike following recessions, as shown in 2009 in Figure 20. While there was a spike in unemployment in 2020, 2022 ushered in some of Oregon's lowest unemployment rates in the past two decades.

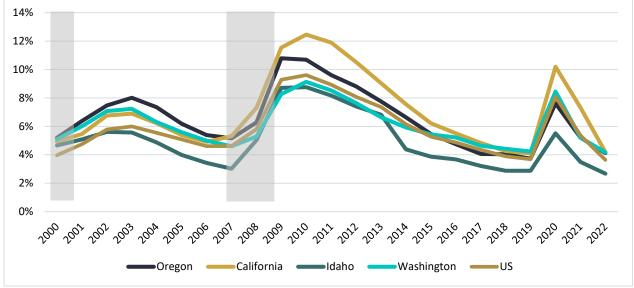


Figure 20: Unemployment Rate (Annual Average) over Time, 2000-2022

Migration & Population Change

While Union County has not quite kept pace with the state of Oregon in terms of growth, it has grown steadily over the past decade. There was a slight population downturn in 2020, in line with the slight leveling in population growth that happened across the state of Oregon during the pandemic years.



Source: Bureau of Labor Statistics, 2022

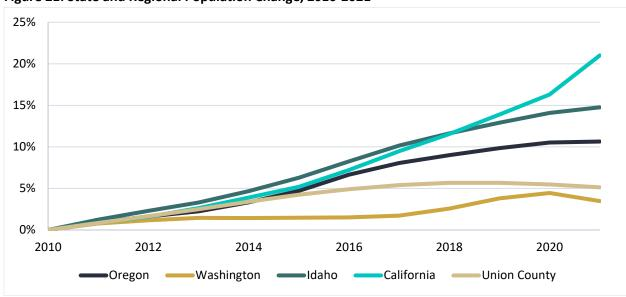


Figure 21: State and Regional Population Change, 2010-2021

Interestingly, except for 2016 and 2017, most of Oregon's growth in the past decade was driven by births and not migration.

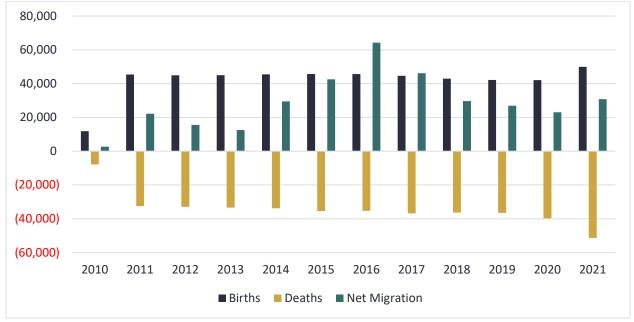


Figure 22: Sources of Population Change in Oregon, 2010-2021

Source: US Census Bureau, Population and Housing Unit Estimates, 2021



Source: US Census Bureau, 2021

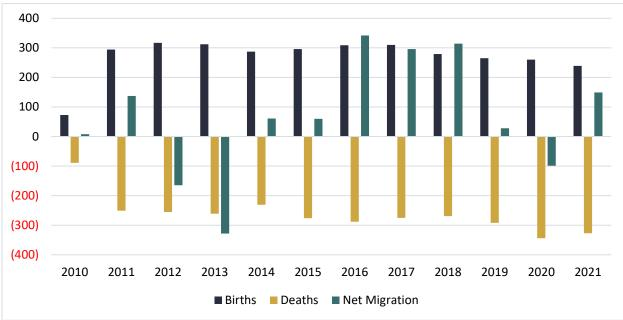


Figure 23: Sources of Population Change in Union County, 2010-2021

Figure 24 presents data from Unacast, a technology company that tracks the movement of devices (i.e., mobile phones, tablets, etc.) These data are imperfect and experimental, but they do have the advantage of telling the right-now story without the lag effect that comes with data from the US government. The Unacast data are also cleaned and normalized such that short-term relocations (vacations, etc.) are not counted as migratory changes.

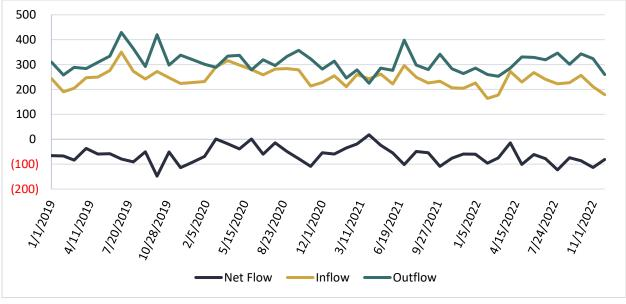


Figure 24: Union County Monthly Migration, 2019-2022

Source: Unacast Monthly Migration Trend Data, 2022



Source: US Census Bureau, Population and Housing Unit Estimates, 2021

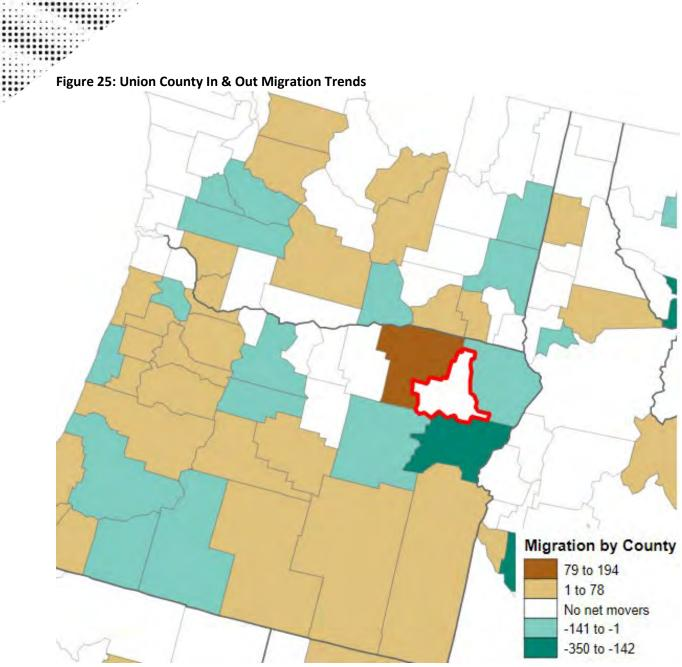
People are mostly moving into Union County from the Northwestern United States, Oregon, California, and Washington. The two notable exceptions are Montgomery County, Texas (just outside of Houston) and Onondaga County, NY (home to Syracuse). Those moving out of Union County are either: moving instate; following national trends and moving north and east to Idaho, Washington, and Montana; or moving to warmer climates like California, Hawaii, and Florida. Notably, the two largest destinations for those moving out of La Grande are bigger cities in the Inland Northwest, Boise (Ada County) and Missoula (Missoula County).

Positive Net Migration From Negative Net			Migration to
Umatilla County, OR	+194	Ada County, ID	(350)
Sonoma County, CA	+78	Missoula County, MT	(179)
Los Angeles County, CA	+71	Baker County, OR	(142)
Montgomery County, TX	+56	Palm Beach County, FL	(111)
Shasta County, CA	+49	Gooding County, ID	(63)
Coos County, OR	+46	Yuba County, CA	(48)
Grant County, WA	+45	Klamath County, OR	(40)
Lane County, OR	+41	Spokane County, WA	(40)
Yamhill County, OR	+41	Benton County, WA	(33)
Onondaga County, NY	+39	Hawaii County, HI	(27)

Table 5: Union County Top In & Out Migration Counties, 2016-2020

Source: United States Census Flow Mapper, 2016-2020





Source: United States Census Flow Mapper, 2016-2020

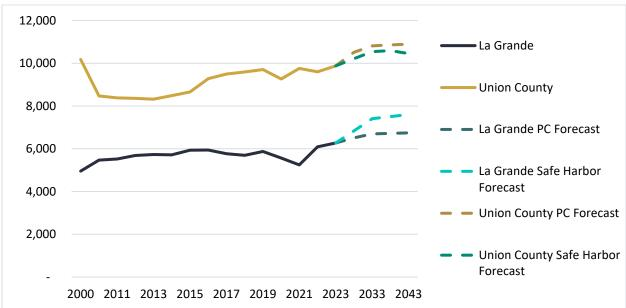
Union County & La Grande Socioeconomic Trends

Population Overview

The population overviews and calculations utilized by the consulting team in this study are from a combination of sources including the federal government, state government, and local sources. All users of this information should be aware that no single data source is perfectly accurate, especially in areas of smaller populations. The solution for this problem is to present these data sources in layers, with the awareness that they may not always concur with one another. Though we make customized adjustments to these estimates when producing our industrial lands analysis, it is important to see the unmodified data straight from the source before making such adjustments.



While the population of La Grande did not change significantly between 2010 and 2022, it did see some comparable rates of average annual growth to Union County and the state (0.2%). However, in the long term, La Grande's average annual growth rate is projected to be slightly higher (0.3%) — surpassing the county rate, while trailing the growth rates at the state and national levels over the next 28 years.





Source: Points Consulting using US Census Bureau, Esri Business Analyst, and PSU, 2023

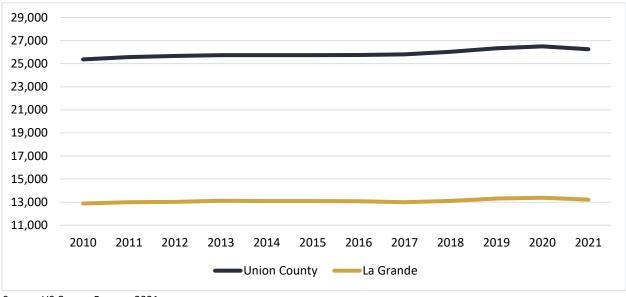


Figure 27: La Grande Historic Population Change, 2010-2021

Source: US Census Bureau, 2021



Table 6: Population Change 2010-2021

Area	2010 Pop	2022 Pop	2050 Fore- casted Pop	'10-'22 Change	'10-'22 % CAGR ¹³	'22-'50 Change	'22-'50 % CAGR
La Grande	13,095	13,404	14,671	309	0.2%	1,267	0.3%
Union County	25,748	26,673	27,866	925	0.2%	1,193	0.2%
Oregon	3.8M	4.3M	5.6M	0.5M	0.2%	1.3M	0.9%
US	308.7M	334.0M	389.0M	25.3M	0.3%	55M	0.5%

Source: Portland State University, Population Research Center, 2021

Table 7: Population Growth Over Time

Region	CAGR Past 9 Years	CAGR Past 4 Years	2021 Population	CAGR Next 4- yrs	CAGR Next 9- yrs
La Grande	0.19%	0.41%	13,212	1.73%	0.86%
Union County	0.29%	0.43%	26,255	0.42%	0.30%
Oregon	1.03%	0.59%	4.3M	1.46%	1.18%
US	0.70%	0.47%	337.1M	1.87%	1.32%

Source: Portland State University, Population Research Center, and Oregon Department of Administrative Services

La Grande has a higher percentage of 15-24 and 25–34 year-olds than any of the other areas of comparison, likely due to Eastern Oregon University's presence in the city. While the under-15 population is roughly the same as the other areas of comparison, the 35+ year-old population is smaller in all categories. The 85+ group, however, is largest in La Grande.

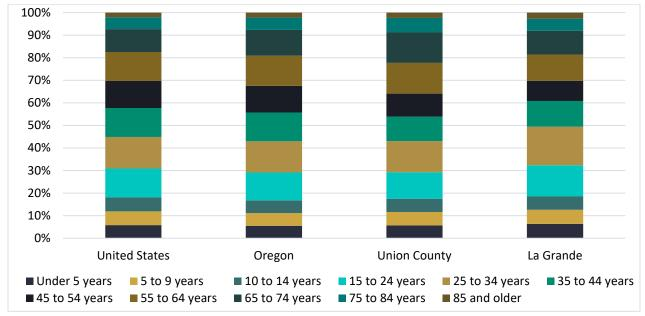


Figure 28: Population by Age

Source: ESRI Business Analyst, 2022

¹³ Note: CAGR stands for Compound Annual Growth Rate, a common way of measuring change over time.



La Grande and Union County are majority-white, with the second largest ethnic groups being other races and two or more races, respectively. Not much will change with these demographics in Union County in the next five years. However, La Grande is projected to see growth in individuals of two or more races.

Region	White	Black or African American	American Indian and Alaskan Native	Asian	Native Hawaiian and Other Pacific Islander	Some other race	Two or more races	Hispanic or Latino
La Grande	83.0%	0.9%	1.0%	1.1%	3.3%	8.1%	2.5%	6.4%
Union County	85.6%	0.6%	0.9%	0.8%	2.0%	1.8%	8.2%	5.2%
Oregon	74.3%	2.0%	1.5%	4.7%	0.5%	6.3%	10.8%	14.0%
United States	61.0%	12.4%	1.1%	6.1%	0.2%	8.6%	10.6%	19.0%

Table 8: Race and Ethnicity Comparison, 2022

Source: ESRI Business Analyst, 2022

Table 9: Race and Ethnicity Projection, 2027

Region	White	Black or African American	American Indian, Alaska Native	Asian	Native Hawaiian, Other Pacific Islanders	Some other race	Two or more races	Hispanic or Latino
La Grande	83.0%	0.9%	1.0%	1.1%	3.3%	2.1%	8.5%	6.4%
Union County	85.6%	0.6%	0.9%	0.8%	2.0%	1.8%	8.2%	5.2%
Oregon	72.8%	2.0%	1.5%	4.9%	0.5%	6.5%	11.8%	14.2%
United States	59.5%	12.3%	1.2%	6.4%	0.2%	8.9%	11.5%	19.4%

Source: Esri Business Analyst, 2022

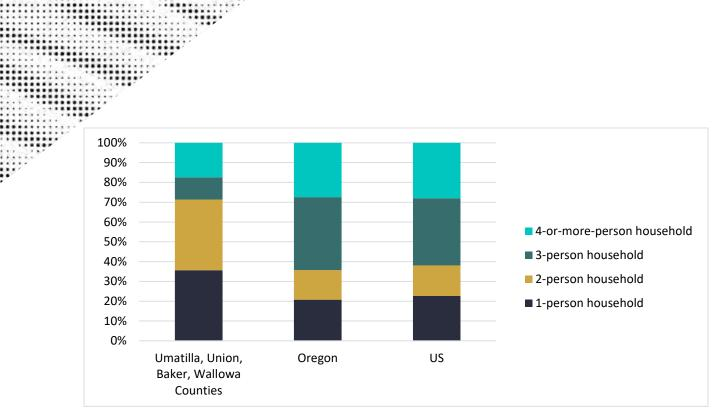
Household Characteristics

Sometimes, the data are not available as specifically as needed. For this section, the consulting team used Public Use Microdata Sample (PUMS) data from the American Community Survey to analyze household characteristics of the region. Since data was not available for Union County alone, the consulting team used data at the most granular level they could source — Umatilla, Union, Baker, and Wallowa counties aggregated (the UUWB region). Given the demographic similarities between the counties, the data should still lend valuable insights into households in and around Union County.

The UUWB region shows significant differences in the composition of households between Oregon and the US. The UUWB region has a much larger percentage of one and two person households than either Oregon or the US. Perhaps the biggest difference is three person households in the region as compared to the greater areas. Although, there is still a significantly smaller population of four or more person households in the UUWB than in the other areas.

Figure 29: Composition of Households





Source: ACS Public Use Microdata Sample (PUMS), U.S. Census Bureau, 2021

With 11.1% of households without home access to the internet, the UUWB has more access to internet than the US average (11.8%), but less access than the state of Oregon (8.8%). Surprisingly, about twice as many households have free access to the internet in the UWWB than both the US and Oregon (5.6%).

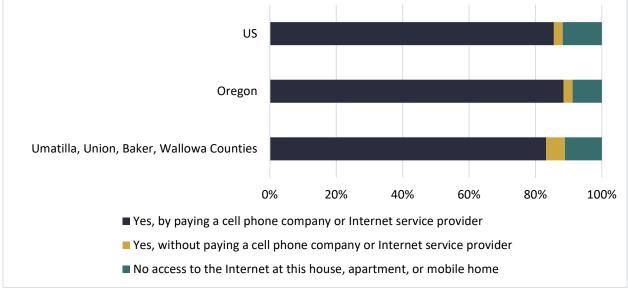
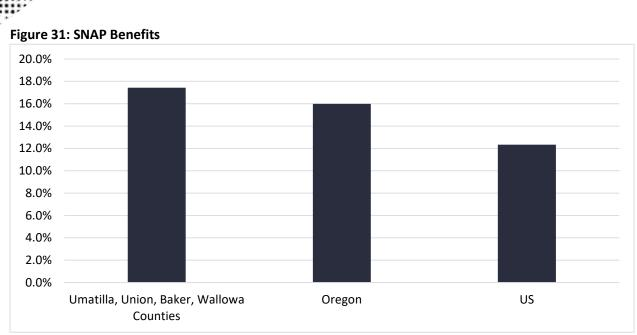


Figure 30: Internet Access

Source: ACS Public Use Microdata Sample (PUMS), U.S. Census Bureau, 2021

A greater percentage of households in the UUWB receive SNAP benefits than in Oregon and the United States. While 17.4% of households are on SNAP in the UUWB, Oregon has 16% and the US, 12.3%.





Source: ACS Public Use Microdata Sample (PUMS), U.S. Census Bureau, 2021

Employment, Earnings, and Establishment Trends

A location quotient (LQ) is a ratio that compares the concentration of a specific industry's employment in a particular area to the national level. It provides a metric for evaluating the prevalence of jobs in a region for a given industry, relative to the same industry across the entire United States (1.0).

Oregon has a very high concentration of businesses in the agriculture, forestry, and fishing sectors. Retail, and accommodation and food services industry concentrations are also higher than the U.S. average.

2010 Jobs 2021 Jobs %Change 2021 LQ Sector 27.3% Agriculture/Forestry/Fishing 40,887 52,044 Mining, Quarrying, and Oil and Gas Extraction 1,762 1,896 7.6% Utilities 4,440 4,869 9.7% Construction 67,856 112,132 65.2% Manufacturing 163,710 182,884 11.7% Wholesale Trade 72,726 74,917 3.0% Retail Trade 182,072 207,577 14.0% Transportation/Warehousing 44,695 70,569 57.9% Information 31,916 37,060 16.1% Finance/Insurance 55,388 56,360 1.8% Real Estate/Rental/Leasing 28,331 17.7% 24,074 Professional/Scientific/Tech 69,546 103,377 48.6% Management of Companies and Enterprises 34,084 50,911 49.4% Admin/Support/Waste Management 21.7% 81,687 99,380

Table 10: Oregon Employment by Industry



2.31 0.20

0.89

0.88

1.04

1.04

1.19

0.89

0.89

0.78

1.05

0.96

1.00

0.87

Grand Total	1.3M	1.6M	23.1%	0.89
Other Services (Excluding Public)	59,998	61.878	3.1%	0.89
Accommodation/Food Services	135,221	146,048	8.0%	1.09
Arts/Entertainment/Recreation	21,786	19,939	(8.5%)	0.94
Health Care/Social Assistance	196,112	271,520	38.5%	1.03
Educational Services	27,421	29,223	6.6%	0.89

Source: Census QWI Explorer, 2022

Union County follows Oregon in industry concentrations. Agriculture, forestry, fishing and hunting shows an astonishing LQ of 3.0, three times the national average. Like Oregon, it has a slightly high LQ in retail. Healthcare also has a slightly higher industry concentration in Union County. However, the high concentration in the agriculture, forestry, fishing and hunting industry has come at the expense of other sectors, as many industry concentrations are well below the U.S. average.

Sector	2010 Jobs	2021 Jobs	% Change	2021 LQ
Transportation and Warehousing	188	276	46.8%	1.0
Professional, Scientific, and Technical Services	209	298	42.6%	0.3
Management of Companies and Enterprises	33	45	36.4%	0.0
Construction	461	589	27.8%	0.5
Agriculture, Forestry, Fishing and Hunting	290	350	20.7%	3.0
Real Estate and Rental and Leasing	69	80	15.9%	1.4
Wholesale Trade	218	248	13.8%	1.0
Health Care and Social Assistance	1457	1633	12.1%	1.6
Administrative and Support and Waste Management and Remediation Services	186	207	11.3%	0.8
Manufacturing	1187	1314	10.7%	1.0
Accommodation and Food Services	816	875	7.2%	0.8
Retail Trade	1248	1333	6.8%	1.2
Arts, Entertainment, and Recreation	51	50	(2.0%)	1.0
Finance and Insurance	220	210	(4.5%)	0.7
Other Services (except Public Administration)	307	287	(6.5%)	1.1
Educational Services	33	29	(12.1%)	0.8
Information	230	86	(62.6%)	0.5
Total	7,203	7,910	9.8%	

Table 11: Union County Average Employment by Industry

Source: U.S. Census Bureau, QWI Explorer

Unsurprisingly, with Eastern Oregon University's campus located in La Grande, the educational services industry dominates employment in La Grande and Union County. Essential services like healthcare, retail, and hospitality and food services also show high employment numbers. However, Union County overall has much larger employment in retail than La Grande, employing approximately twice as many workers. Aside from essential services, public administration has high employment in both areas. The next tier of employment diverges between Union County and La Grande. While Union County has high



numbers of manufacturing and wholesale trade workers, La Grande has many workers in the professional, scientific and tech services, and other services industries.

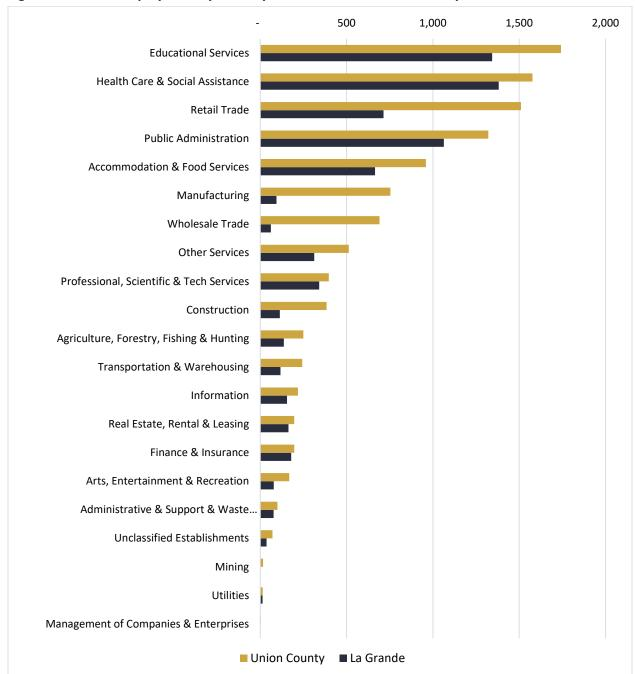




Table 12: Total Establishments by Industry in Union County, 2021



Source: Esri Business Analyst, 2022

Industry Title	Establishments
Agriculture, Forestry, Fishing, Hunting	77
Utilities	4
Construction	114
Manufacturing	32
Wholesale Trade	31
Retail Trade	96
Information	19
Finance and Insurance	37
Real Estate and Rental and Leasing	21
Professional, Scientific and Technical Services	58
Management of Companies and Enterprises	4
Administrative, Support and Waste Management	37
Health Care and Social Assistance	207
Accommodation and Food Service	77
Other Services	91
All Industries	1,034

Source: US Bureau of Labor Statistics, Quarterly Census of Employment and Wages

Union County's business landscape is mostly comprised of small businesses with fewer than five employees. In fact, the percentage of businesses inversely scales with the size of the business. All told, 78% of businesses in Union County employ fewer than ten employees.

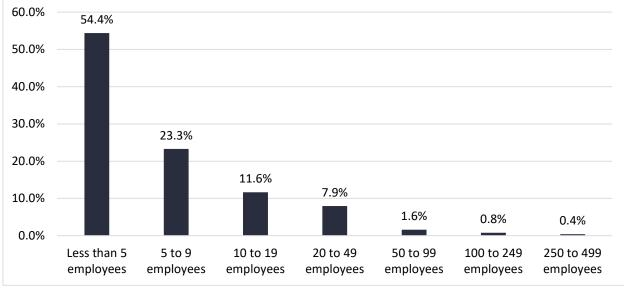


Figure 33: Establishments by Number of Employees in Union County, 2020

Source: U.S. Census Bureau, County Business Patterns, 2020



Employment & Income in La Grande

The following series of charts show the trends in employment and income in La Grande since 2015. The black bands surrounding the gold trendline represent the margin of error for each annual data point. 2019 saw a rise in employment in both La Grande and Union County. While the pandemic caused a drop in total employment in both areas, Union County as a whole recovered more quickly than La Grande, returning to its pre-pandemic trajectory in 2021. La Grande's total employment has decreased 10% since 2015, a decrease of about 600 jobs in six years. Conversely, Island City has had an increase of 1.5% in total employment over the same period.¹⁴ The overall pattern seems to consistently suggest that La Grande's employment is decreasing and Union County's is increasing.

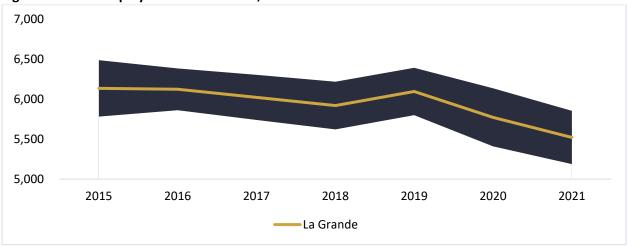
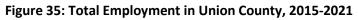
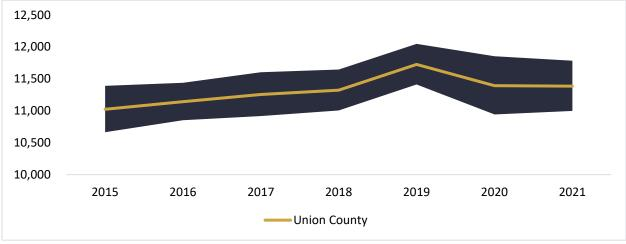


Figure 34: Total Employment in La Grande, 2015-2021

Source: U.S. Census Bureau, 2022



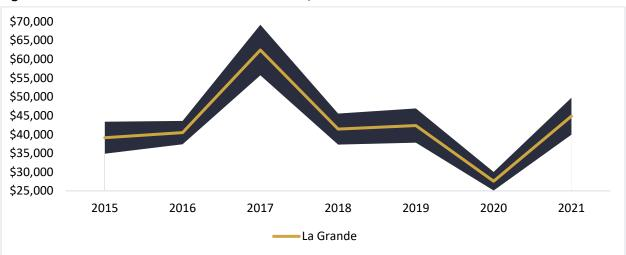


Source: U.S. Census Bureau, 2022

¹⁴ U.S. Census Bureau, American Community Survey, Table DP03



Median household income (MHI) in La Grande and Union County has followed a similar trajectory in the period between 2015 and 2021. The drivers behind some of the income increase in La Grande may be the services sector and jobs in the information industry. These two sectors experienced increases to their average quarterly earnings of over 50% in the period from 2015 to 2021.¹⁵ However, Union County has, on average, an MHI that is \$5,870 higher than La Grande's MHI, with the MHI in Island City being close to \$13K higher.¹⁶ While MHI in both areas has varied considerably in the past six years, both La Grande and Union County had a higher MHI in 2021 than in 2015.





Source: U.S. Census Bureau, 2022

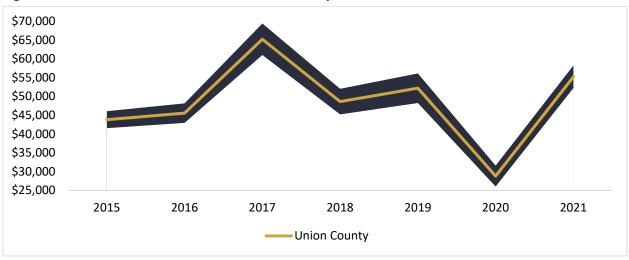


Figure 37: Median Household Income in Union County, 2015-2021

Source: U.S. Census Bureau, 2022

 ¹⁵ PC Calculation based on Esri Business Analyst data (2021), and U.S. Census Bureau QWI (2021).
 ¹⁶ U.S. Census Bureau, Ibid.



The distribution of workers in each age group is roughly the same in Union County and La Grande. Where the real difference emerges is in the wages earned. There are proportionally more workers in the higher earnings range in Union County than there are in La Grande. While 40% of workers in Union County make more than \$3,333 a month, that group is 36% percent of the workforce in La Grande. This also translates to a higher percentage of middle and lower-wage workers in La Grande than in Union County. While 4% is not a large gap, it is interesting to note that the highest wages in Union County are not being earned in La Grande, the county seat. Educational attainment is essentially the same between La Grande and Union County.

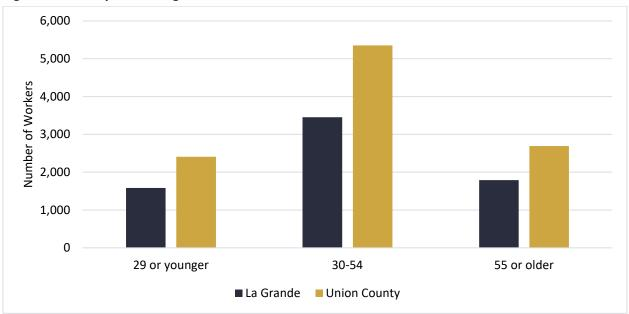


Figure 38: Jobs by Worker Age and Location, 2019

Source: U.S. Census Bureau, OnTheMap Application and LEHD Origin-Destination Employment Statistics (Beginning of Quarter Employment, 2nd Quarter of 2002-2019).



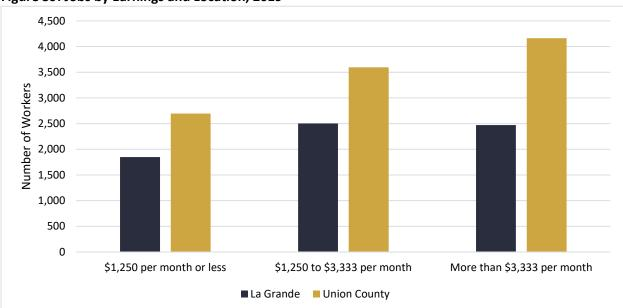


Figure 39: Jobs by Earnings and Location, 2019

Source: U.S. Census Bureau, OnTheMap Application and LEHD Origin-Destination Employment Statistics (Beginning of Quarter Employment, 2nd Quarter of 2002-2019).

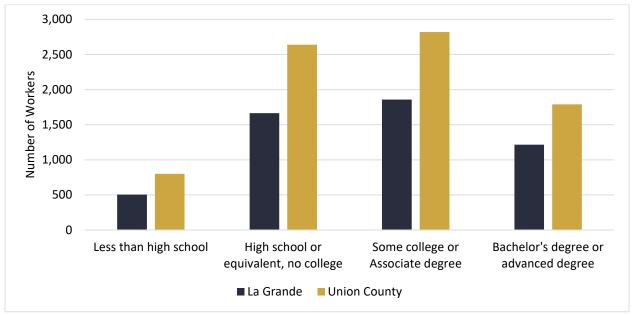


Figure 40: Jobs by Worker Educational Attainment & Location, 2019

Source: U.S. Census Bureau, OnTheMap Application and LEHD Origin-Destination Employment Statistics (Beginning of Quarter Employment, 2nd Quarter of 2002-2019).



Commuter & Transportation Data

La Grande is a transportation hub with an interstate, several major highways, and railroad lines going through the city. This is an important consideration as goods need to move in and out on those routes. Traffic flows can show the levels of activity on commercial corridors and how those levels change over time. Unfortunately, railroad transportation data are not available for the lines that go through La Grande. However, the Oregon Traffic Monitoring System does provide data on traffic through the city.

The consulting team identified five key areas of interest in and around La Grande for consideration of traffic flow, as shown in Figure 41.

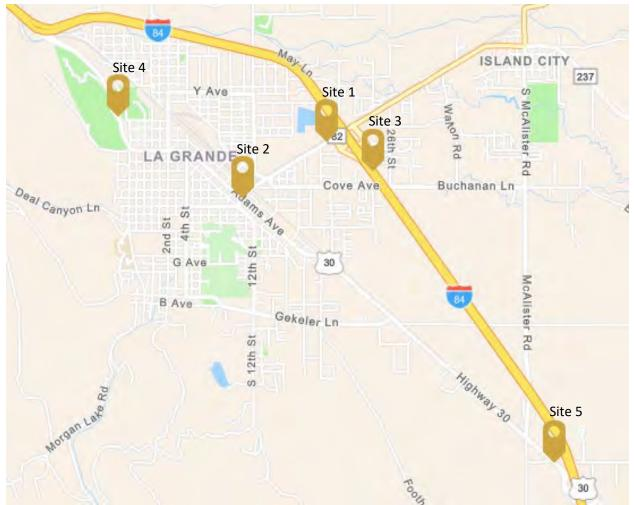
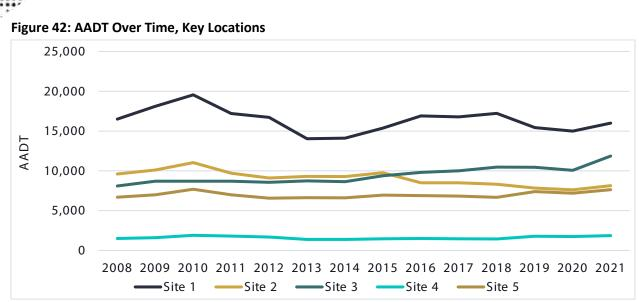


Figure 41: Key Locations of Traffic Flow

Source: Points Consulting using ESRI Business Analyst and Oregon Traffic Monitoring System, 2022

Figure 42 shows annual average daily traffic (AADT) in the key locations from 2008 to 2021. Site 1, roughly halfway between the city centers of La Grande and Island City, consistently has the most daily traffic over time. However, in the past five years, Site 2 downtown has decreased in traffic, while site 3 along I-84 has increased. Sites 4 and 5 have maintained a low, steady flow of traffic over the years.





Source: Oregon Traffic Monitoring System, 2022

About half the people who work in La Grande live in La Grande or Island City. The same can be said for people who live in La Grande, about half work in town or in Island City. Most people who live in La Grande and out-commute for work are commuting to the nearest neighboring cities of notable size: Baker, Hermiston, and Enterprise. However, a few are working in Portland, perhaps remotely. Workers who commute into La Grande are all living in neighboring areas, with the notable exception of Bend, again, likely remote workers.

City/Place	Count	Share
La Grande, OR	1,964	43.8%
Island City, OR	183	4.1%
Union city, OR	153	3.4%
Pendleton, OR	125	2.8%
Baker City, OR	114	2.5%
Elgin, OR	105	2.3%
Cove, OR	52	1.2%
Hermiston, OR	46	1.0%
North Powder, OR	32	0.7%
Bend, OR	28	0.6%
All Other Locations	1,681	37.5%

Table 13: Where Workers Live Who are Employed in La Grande

Source: U.S. Census Bureau, On-the-Map, 2020

Table 14: Where Workers are Employed who Live in La Grande

City/Place	Count	Share
La Grande, OR	1,964	46.7%
Island City, OR	196	4.7%
Baker City, OR	102	2.4%
Pendleton, OR	99	2.4%



Portland, OR	98	2.3%
Hermiston, OR	64	1.5%
Enterprise, OR	44	1.0%
Ontario, OR	32	0.8%
Salem, OR	31	0.7%
Richland, WA	30	0.7%
All Other Locations	1,547	36.8%

Source: U.S. Census Bureau, On-the-Map, 2020

All told, there are about 2,000 workers living and working in La Grande, with 2,500 commuting in, and 2,200 commuting out of La Grande.

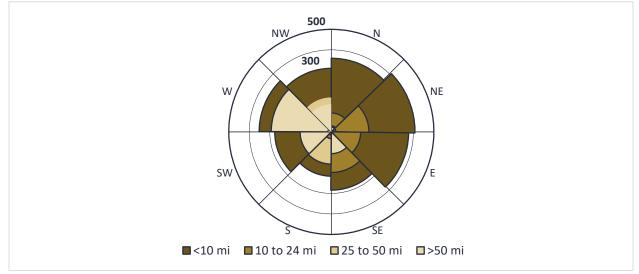
Figure 43: Commuter Inflow and Outflow from La Grande



Source: U.S. Census Bureau, On-the-Map, 2020

As noted previously, Figure 44 shows that those who are commuting out of La Grande for work are commuting to the North and East, primarily.

Figure 44: Distance and Direction of Commute for Workers in La Grande



Source: U.S. Census Bureau, On-the-Map, 2020



4. Employment Forecast & Future Land Use Needs

Determining employment land requirements by community depends on first determining the number of jobs that exist in each community. Unlike some other forms of employment statistics, this employment forecast considers jobs by "place of work" rather than by "place of residence." In other words, the actual number of employed persons in La Grande is higher than the numbers shown in this section. In the long-run, enabling more workers to both live and work within the same community (rather than out-commute) is one of the probable and desirable outcomes from economic development.

The consulting team followed DLCD guidance related to Goal 9 employment forecasting for La Grande, which includes the option for a "safe harbor" forecast method and a custom forecast option. The safe harbor method involves extrapolating the Employment Department's 10-year regional forecast for the Eastern Six counties (Baker, Grant, Harney, Malheur, Union, and Wallowa Counties) and applying it to La Grande. On the other hand, our custom forecast method relies on changes to employment over the past 30-years and shifts in the population-to-employment ratio within each community.

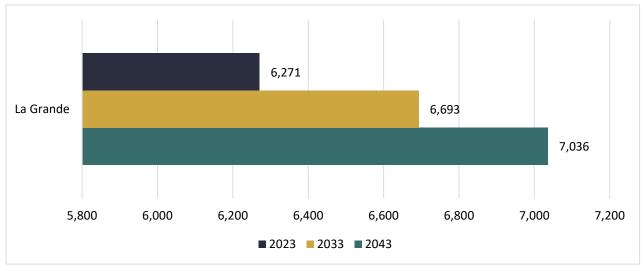
Despite some differences in approach, both methods yielded similar job forecasts for 2033. However, when projecting over the next 20 years, the safe harbor method predicts an increase of 765 jobs, while our custom forecast results in a gain of 472 jobs. Notably, PSU's June 2023 population forecasts for Union County indicated a swifter growth rate for the City of La Grande within the projection period, contributing to the higher numbers in the safe harbor forecast for 2043. Consequently, the variance between these two projections provides us with a low-end and high-end estimate for the growth potential in La Grande. The charts and tables below primarily show the data from the safe harbor projection.

Employment Forecast

Tables 15-16 and Figures 45-46 illustrate the overall job growth rate, as well as the change in employment over time by industry. The forecasts carried out using the state's safe harbor method show a steady increase in employment over the next 20 years for the City of La Grande. Projections show a 6.7% increase over the next ten years for total non-farm employment, and a 12.2% increase over the next twenty years, for a total gain of 765 jobs.

The industry that projections show is going to grow the most in terms of raw numbers over the next 20 years is the services sector, however wholesale trade will experience the largest percentage increase, with a gain of 73.5%. Services are industries that render services rather than products (such as insurance, auto repair, etc.). Wholesale trade includes businesses that hold goods in warehouses that are ultimately shipped to consumers or retail outlets. On the other end of the scale, the finance and insurance, and real estate sectors will add the smallest number of total jobs until 2043 — even slightly decreasing in 2033 — and the services industry will have the lowest percentage growth rate, with an increase of 7.4%.







Source: Points Consulting using State of Oregon Employment Department, and PSU, 2023

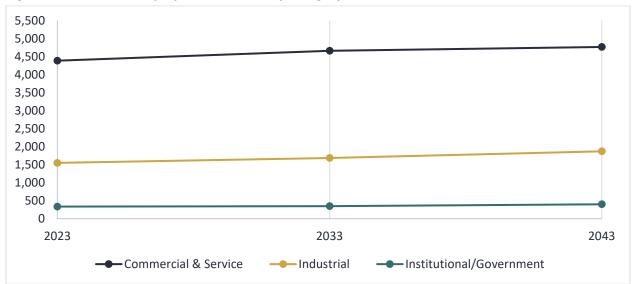


Figure 46: La Grande Employment Forecast by Category, 2023-2043

Source: Points Consulting using State of Oregon Employment Department, and PSU, 2023

Table 15: Numerical Change in Employment Comparison Between Safe Harbor and 10-year Forecast,2023-2033

	Safe Harbor Fo	recast Method	Points Consulting Forecast Method		
Category	10-yr change	20-yr change	10-yr change	20-yr change	
Construction & Mining	58	64	35	39	
Mfg.	47	66	41	42	
Transport., Com. & Utilities	28	128	68	79	
Wholesale Trade	4	64	34	39	



Retail Trade	31	64	33	40
Finance, Insurance, Real Estate (FIRE)	(5)	63	33	39
Services	250	253	146	156
Industrial Subtotal	136	321	178	199
Commercial & Service Subtotal	276	381	211	234
Government	11	63	33	39
Grand Total	423	765	422	472

Source: Points Consulting using State of Oregon Employment Department, PSU, US Census Bureau, and Esri Business Analyst, 2023

Category	Current Employment (2023)	Expected Employment (2033)	Percent Growth (10- Years)	Expected Employment (2043)	Percent Growth (20- Years)
Construction & Mining	329	387	17.5%	393	19.3%
Manufacturing	755	802	6.2%	821	8.8%
Transportation, Com. & Utilities	378	405	7.3%	505	33.8%
Wholesale Trade	87	90	4.2%	150	73.5%
Retail Trade	736	767	4.2%	800	8.7%
Finance, Insurance, Real Estate (FIRE)	206	201	(2.3%)	269	30.9%
Services	3,445	3,695	7.3%	3,699	7.4%
Industrial Subtotal	1,549	1,684	8.8%	1,870	20.7%
Commercial & Service Subtotal	4,387	4,662	6.3%	4,768	8.7%
Government	335	347	3.3%	399	18.9%
Grand Total	6,271	6,693	6.7%	7,036	12.2%

Source: Points Consulting using State of Oregon Employment Department, and PSU, 2023

Employment Lands Forecast

Job growth is the primary driver of land demand. Therefore, given the positive jobs outlook for the City of La Grande, we project an increase in the demand for land for both industrial and commercial purposes. Based on current observed statistics and published metrics in other eastern Oregon Goal 9 studies, the land demand forecast for La Grande in 2043 is approximately 58.9 acres, with around 30.7 acres for industrial uses and 28.2 acres for commercial uses.

Each estimate of land demand shown in Table 17 was adjusted based on existing supply, the employment forecast, and a real estate absorption factor that is encouraged by DLCD guidance. The consulting team also included a 20% public lands adjustment, which accounts for roadways, easements and rights-of-way that would be built into currently vacant and redeveloped parcels once they are developed, based on values observed in other approved DLCD reports.



	2033				
Land Use	Emp/ Acre (Current)	Forecasted New Emp.	Public Lands Adj.	Real Estate Vacancy	Land Demand (Net Acres)
Industrial Acres	9	136	20%	5%	12.9
Commercial	13	287	20%	5%	18.2
	2043				
Land Use	Emp/ Acre (Current)	Forecasted New Emp.	Public Lands Adj.	Real Estate Vacancy	Land Demand (Net Acres)
Industrial Acres	9	321	20%	5%	30.7
Commercial	13	444	20%	5%	28.2

Table 17: Employment Lands Forecast for La Grande (2033, 2043) 1

Source: Points Consulting, 2023

Future Land Use Conclusions

There is more to the consideration of land demand than strictly the gross acreage of employment lands. As noted in Chapter 2, the majority of redevelopable and vacant lands are very small. The three industrial lots over 20-acres in size are effectively unusable in the short-term due to land-ownership issues. These three lots are also inhibited by a limited use overlay, reserving them for large industrial developments; two for a 20+ acre project, and one for a 50+ acre project. ¹⁷ Though there are more usable commercial lots in the City's existing inventory, these have also proven to be too small for some purposes. The option of combining parcels into larger lots is also not feasible because virtually all lots are privately owned and separated by existing roadways.

As summarized in the Land Availability Limitations section later in Chapter 5, the number of lost economic development opportunities for the City in the past ten years is further empirical evidence that the City is *already* constrained, even prior to accounting for the next twenty-years of job growth. Based on common needs for industrial-type businesses, the consulting team recommends adding an additional 90-acres of industrial land to the City's inventory. On the commercial side, in-fill opportunities are still present in certain locations, but to provide space for certain types of businesses that have already inquired into La Grande and landed elsewhere, more capacity is required on this front also. PC recommends an additional 25-acres. This would provide available space for larger scale commercial businesses such as big-box stores, truck-stops, and chain hotels. Adding this capacity as soon as possible would allow La Grande to "catch up" to an equilibrium point with existing demand.

Including both the catch-up quantities and the forecasted growth we anticipate the demand for industrial commercial lands by 2043 to be: +121 acres of industrial land (or a 20% increase in industrial lands above existing inventory), and +63 acres of commercial land (a 14% increase).

Parcel Sizes and Zoning Districts

For planning purposes, it is helpful for the City to understand how the recommended commercial and industrial acreage should be split by zoning district and parcel sizes. The challenge with this task is lining

¹⁷ Per La Grand's Land Development Code, Article 3.11, <u>https://www.cityoflagrande.org/planning-</u> <u>division/documents-and-reports/pages/land-development-code</u>.



up land use parameters by district with industry sector employment data. Permissible business activities by zoning district provide some guidance but they do not align perfectly with standard NAICS-code based industries. For example, general industrial manufacturing is permitted by-right in both the I-1 and I-2 districts, with suitability determinations left at the discretion of the Planning Commission.¹⁸ Hence, where PC's employment forecast in Table 16 provides statistics for activities such as Manufacturing, such businesses could locate either in the I-1 or I-2 districts. Additionally, La Grande's land use zones are not highly discriminating on minimum lot sizes by district.¹⁹

Therefore, the best determination of future land use requirements is to be found be found in examining density patterns for existing lots, along with typical land intensity patterns for recent business expansions and relocations in Eastern Oregon. These factors indicate that business park and light industrial businesses (those suitable for I-1) tend to require smaller lots, 2-5 acres, whereas heavy industrial businesses (those suitable for I-2) tend to require lots of 20+ acres. Commercial usage is a bit more straight-forward as businesses in the typical General Commercial district (GC) require roughly 0.6 acres per lot, and those in the Interchange Commercial (IC) average closer to 1.5 acres per lot.²⁰ To add one further wrinkle to this consideration, the City of La Grande is actively augmenting its zoning code to allow for maker-space activities in the downtown corridor between Jefferson St. and Washington St., which could result in a new zoning district or an overlay district within the existing GC district.

Table 18 extrapolates the following findings from these assumptions. The recommended 184 acres could result in between 48 and 88 additional lots. In the commercial category, the majority of land should go toward lots in the IC or other, as yet to be designated, low-intensity commercial district, resulting in between 38 and 22 additional lots. In the industrial category, I-2 is anticipated to capture the majority of new lands but, due to size requirements of 20-50 acres/lot, generates just one to three additional lots. Light-industrial could require between six and 11 new lots in the range of 4.5 to 7.5 acres.

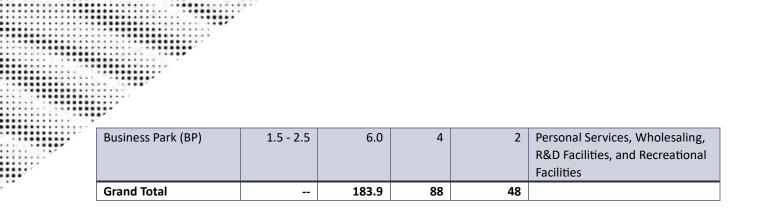
District Type	Acreage Range	Gross Acreage	High-End Lots	Low-End Lots	Business Examples
General Commercial (GC)	0.5 – 1	15.8	32	16	Finance, Real Estate, & Professional
Interchange Commercial (IC) or Other Low-Intensity Commercial	1.3 - 2.2	47.4	38	22	Chain Restaurants and Lodging, Strip Malls, and Maker Spaces
Light Industrial (I-1)	4.5 - 7.5	48.3	11	6	Product Assembly, Transportation, and Construction
Heavy Industrial (I-2)	20 – 50	66.4	3	1	Product Fabrication from Raw Materials

¹⁸ Ibid. See Section 2.2.011 and Section 2.2.012.

²⁰ Based on land-use patterns from La Grande's existing developed lots that are appropriately suited for their underlying district.



¹⁹ Ibid. see Article 5.2 on minimum lot sizes.





5. Community Engagement Summary

The consulting team conducted a series of interviews with key stakeholders and community members on March 8, 2023. Interviewees included city employees, area realtors, and members of local business organizations. From these interviews, several key themes emerged.

Active and Growing Downtown

According to participants, La Grand's downtown is productive and growing. One interviewee said that she knows of multiple businesses that want to move downtown and are looking for space. Furthermore, multiple historic buildings have been renovated and put to new use in recent years. This is, in part, because downtown revitalization had been a big priority for La Grande's urban renewal goals. Downtown also hosts multiple events throughout the year.

Although there are not many vacancies downtown, participants state that they would like to see more retail, entertainment and activities, and restaurant space downtown. Specifically, one participant said that there's a need for a "third space" for people to go that is not work or home. Another participant suggested that might be achieved if some of the professional services (insurance, real estate, service industries) would move out of the downtown area to create more available real estate.

Transportation, Manufacturing, Distribution, and Technology

Given La Grande's proximity to multiple transportation corridors (I-84, the railroad, and the local airport), several interviewees suggested that the city is primed to take advantage of its strong logistical location. One participant suggested a shipping hub. Others suggested more generally that larger distribution and manufacturing businesses would be an all-around good fit for La Grande. On the flip side, several participants said they would like to see growth in the tech sector, an area in which La Grande has not seen much development up to this point. Overall, shortages of industrial space came up frequently in the team's interviews.

Labor Shortages

Labor shortages in La Grande were also discussed in multiple interviews. A variety of reasons were offered up for the shortages: lack of daycare, lack of housing, and an overall lack of qualified workers. One participant suggested a trade school might help funnel more young people into the workforce. Another participant said that, although Eastern Oregon University is creating qualified workers, the students don't stay in town after they graduate. Someone else said that they know of businesses that would expand if they could, but they don't have the workers to do so.

Lack of Suitable Lodging

Although there are hotels in La Grande, interviewees indicated a gap in the market for mid to high-end lodging. Current hotel stock in the area is aging and deteriorating. Upper-level family and mid-level corporate travelers do not currently have good lodging options in the city. One participant said that out-of-town sports teams traveling for tournaments are often accommodated outside of La Grande, which is a significant lost opportunity for the area. Another participant mentioned that a hotel space with a convention area would be a nice addition to the city, especially given the sporting venues in the area.



Someone also made the point that more hotels would relieve some of the pressure on the short-term rental market, which has grown significantly since Covid.

Missed Opportunity with Highway Traffic

Several people mentioned that La Grande could do more to pull traffic off the I-84 into the city. Given La Grande's hub-like position, traffic going and coming from destinations like Portland, Boise, Joseph, and Pendleton travels right by La Grande. One interviewee mentioned that simple changes like more inviting lighting on the exit ramp to La Grande would go a long way to making the city more appealing to passers-by. Others mentioned that better hotel accommodations and recognizable restaurants would likely draw more travelers into La Grande.

Housing

Several participants brought up the issue of housing. One interviewee stated that growth in the business sector must also include housing growth. Anecdotally, there seems to be a shortage of housing for higher-level professional workers, such as doctors or professors. An interviewee said that the hospital and university has had issues recruiting as the people who would otherwise take the job can't find suitable housing for them and their families. "The workforce challenge is downstream from the housing challenge."

Local Desire for More Restaurants/Retail

Interviewees indicated that, in their opinion, La Grande locals would like to see more national franchise family restaurants and retail stores in their city. Participants mentioned that franchise restaurants such as Applebee's or TGI Fridays are located in neighboring cities and may do well in La Grande. Several people mentioned that locals want more retail and grocery options such as Costco, WinCo, Old Navy, Marshalls, and TJ Maxx. However, one participant indicated that although locals want those options, retail hasn't thrived in the past in La Grande due to overall low demand.



6. Economic Opportunities Assessment

Economic Development Opportunities

The economic opportunities of La Grande cannot be derived strictly from quantitative information such as past population and employment records. DLCD guidance permits and encourages assessment of each communities' assets, opportunities, and long-term community planning goals. As such, this section contains a brief treatment of each community's perception of its own employment lands situation along with real and prospective economic development opportunities.

Cottage Manufacturing

Manufacturing businesses in the United States are typically divided between boutique (or cottage) manufacturers and multi-national manufacturers. Among the latter, La Grande currently hosts wood products company, the Boise Cascade Corporation, and snack food manufacturer, Mondelez International. Beyond these, the City is headquarters for many cottage manufacturing businesses employing between 5 to 20 workers per establishment. These businesses are spread across a variety of subindustries such as outdoor products, cosmetics, and wood products. La Grande's location on I-84 just 170 miles from Boise and 260 miles from Portland places it directly in the middle of the supply chain of vendors and suppliers between each of these Pacific Northwest industrial centers. Though small scale currently, any of these businesses could hit a growth phase which would require both more employees and more industrial space.

La Grande Business & Technology Park

The La Grande Business & Technology Park sits within the city limits of La Grande, 1.5 miles away from exit #263 on I-84. The Park holds 62.4 net acres of flat buildable land, 25 acres of which is certified as shovel ready. Lots range in size from one to over eight acres. Park utilities include improved streets, curbs and sidewalks, electrical service, telecommunications/fiber, accessible natural gas, and municipal water and wastewater.²¹

Healthcare Facilities and Treatment

Grande Ronde Hospital is located in La Grande. The hospital system has a twenty-five bed critical access hospital and thirteen outpatient clinics. The hospital employs over 700 people and is in the process of expanding their facilities. The new facilities currently in construction will encompass almost 96,000 square feet of space.²²

Eastern Oregon University

Eastern Oregon University (EOU) is a public university, established in 1929. According to the university's 2021 evaluation, the university is Union County's third largest employer, with 509 employees. The

²² Grande Ronde Hospital and Clinics website, <u>https://www.grh.org/about-us/</u>, accessed August 2023.



²¹ City of La Grande website, <u>https://www.cityoflagrande.org/economic-development-division/pages/la-grande-business-park</u>, accessed July 2023.

university pays on average \$43,357 per year. In the fall of 2021, 2,825 students were enrolled in EOU. Enrollment has declined overall 33.3% in the past decade.²³

La Grande Urban Renewal Agency and TIF District

La Grande's Urban Renewal Agency Plan was adopted in 1999 with six goals: revitalize downtown, create high quality family wage jobs, retail development, housing, transportation, and community facilities. As of 2018, the Urban Renewal Agency (URA) has three established funding programs for projects within the urban renewal district, pictured in Figure 47. The Downtown Building Façade Grant Program provides grants between \$500 to \$7,500, with the goal of assisting owners of historic downtown buildings with minor exterior renovations. The Call for Project Grants Program was established to assist property owners with larger reinvestments of new construction projects. These grants range from \$5,000 to \$75,000 and can be used for any capital construction activity inside the district. In 2023, the program allocated a \$350,000 budget and nine projects were submitted for consideration.²⁴ Finally, the Traded Sector Business Attraction Program (La Grande Business and Technology Park) provides cash incentives for commercial and industrial projects, with a primary focus on the La Grande Business and Technology Park. The program awards grants up to \$200,000, with a minimum project cost of \$500,000.²⁵

In conjunction with the URA, La Grande has a tax increment financing (TIF) district. The TIF district allows La Grande to capture the future anticipated increase in tax revenues that is generated by a project in order to invest in current urban renewal.

https://www.oregon.gov/highered/research/Documents/Reports/2021-University-Evaluation-EOU.pdf.

²⁵ City of La Grande website, <u>https://www.lagrandeed.com/about/city-of-la-grande-urban-renewal-agency/p/item/13587/urban-renewal-funding-opportunities-policy</u>, accessed August, 2023.



²³ Summary Points, Eastern Oregon University Evaluation, February 2022,

²⁴ "Urban Renewal Agency, Urban Renewal Advisory Commission to allocate \$350,000 in project funding", Isabella Crowley, The La Grande Observer, <u>https://www.lagrandeobserver.com/news/local/urban-renewal-agency-urban-renewal-advisory-commission-to-allocate-350-000-in-project-funding/article_6d1d65c2-186d-11ee-9e71d76569643800.html, accessed August, 2023.</u>

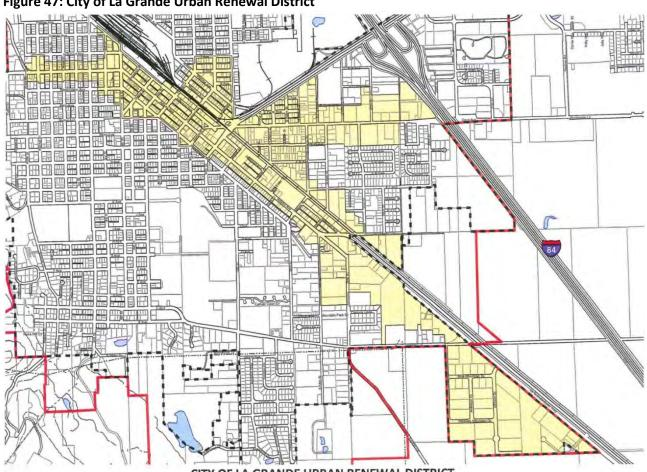


Figure 47: City of La Grande Urban Renewal District

CITY OF LA GRANDE URBAN RENEWAL DISTRICT

Source: City of La Grande

Recreational Assets

La Grande is in an area of outstanding natural resources. Surrounded by mountains, rivers, and National Forests, La Grande is a destination for many seeking outdoor recreation. These assets not only create an economic impact due to tourist traffic but serve as a magnet for a workforce that is looking for a high quality of life with exceptional recreational opportunities. Some of the most notable recreational opportunities in the area include:

- Morgan Lake
- Mt Emily Recreation Area
- Ladd Marsh Wildlife Area
- Grande Ronde River
- The Grande Tour Scenic Bikeway
- Hells Canyon Scenic Byway
- The Grande Tour Route
- **Umatilla National Forest**



- Wallowa-Whitman National Forest
- Fox Hill Campground
- Hot Lake Springs
- The Blue Mountains

Land Availability Limitations

Information from the City of La Grande Economic Development office indicates that a lack of appropriately sized lots that owners are willing to part with has been an issue in closing economic development deals over the past several years. In any industry involving sales, it is important to study such "lost leads" as it can help explain what factors lead to the prospect not accepting the deal. In this case, it can help the City of La Grande understand what prevented an otherwise feasible business expansion or relation.

Several examples can be cited as evidence that existing lands in the UGB are not suitable for the needs of prospective businesses. In summer 2023, the City of La Grande failed to secure a prospective outdoor equipment manufacturing company that was looking for 100-acres of industrially zoned land. Though these lands are technically available within the La Grande UGB, existing private landowners were not willing to sell their land at that time. Earlier in 2023, a package distribution center was also forced to look elsewhere when company representatives were unable to find a willing seller in proximity to the Business Park and airport.²⁶

Parcels that are owned by the City or the URA have drawn some interest from buyers but there are only four remaining vacant parcels, which are each roughly an acre in size. Among private landowners, there are several unaffiliated private owners who have shown an unwillingness to sell the land when offered a market rate price. To cite several prominent examples:

- One 40+ acre parcel in the vicinity of the airport is a registered Oregon Century Farm. Part of
 this parcel is zoned industrial and part agricultural. Though Century Farm's status with the
 Oregon Farm Bureau Foundation²⁷ puts no legal limitations on land-use, it does project a desire
 for the owners to maintain the land in line with historic agricultural usage.
- Much of the land zoned as "Business Park" along Gekeler and HWY-30 is owned by a privatelyowned by a single private-sector company.

Lost industrial opportunities are the easiest to identify because there is such a drastic gulf between supply and demand, the issue has also affected commercial opportunities as well. La Grande's growth and economic diversity has drawn attention from a variety of business investors in fields as diverse as commercial offices, grocery stores, breweries, and hotels. In most cases, these investors are looking for greenfield between 18-60 acres that can be built to the owners' specifications. The lack of contiguous commercial parcels of these sizes has made these opportunities a non-starter.

²⁷ Oregon Century Farm & Ranch Program: <u>https://centuryfarm.oregonfb.org/</u>



²⁶ Memo from City of La Grande Economic Development Department, dated July 31, 2023

Recommendations for Economic Development Enhancements

In the course of the project team's work, we observed certain opportunities that could be worth further investment to spur economic development over the next 20-years. The recommendations are not directed to any particular body, as the organization to take action depends on the location, the resources, and the interest in taking the next steps. These ideas are briefly summarized below:

Challenging Parcels & Goal 14: The cluster of industrial parcels in the southeast corner of the City including both the business park and adjacent to the airport face significant limitations due to ownership issues. These conditions call for a deep dive of land use opportunities via the Goal 14 process, which the City of La Grande is already in the process of implementing. In particular, the Goal 14 process should include conversations with landowners in the area to the south of Island City and the east of La Grande (i.e., south of Cove Ave/Buchanan Lane), which could potentially be annexed by either city.²⁸ That said, the City of La Grande needs to approach these topics carefully in light of Ballot Measure 7 and the potential for takings disputes.

Strategic Investment within the Urban Renewal District: The consulting team's site visit and subsequent research indicate that there are numerous land-owners across the City who are making suboptimal use of their commercial and industrial properties. Though the City cannot force change on these property owners, investing in capital and community assets through the URA could help leverage market change in that direction. Investing in lands (whether owned by the city or private investors) in the small and medium sized lots (identified in Figures 6 and 7) within the UGA are among the best tools that the City has for upping the standard for commercial and industrial properties in the City. The BLI identifies numerous small parcels that are redevelopable or vacant along Adams Street and Jefferson Street. The economic development department could take a targeted approach to discuss URA funded upgrades to these properties.

City Acquiring More Real Estate Assets: As noted in the Economic Development Opportunities section of this study, the challenge for the City of La Grande is not strictly the number of employment lands available, as there are a fair number of small in-fill parcels available throughout town. A compounding challenge is that the City only owns 12 parcels that are considered redevelopable or vacant. None of these parcels are larger than 1.1 acres and overall compose just 3.9 acres.²⁹

 The process of cities acquiring raw land for redevelopment is challenging in Oregon outside of brownfield situations. That said, there appears to be no prohibition against municipal agencies being long-term owners of commercial and industrial properties that can be leased out to businesses. In fact, this practice is quite common among Oregon's Ports, for example, as 15 of the 23 state sanctioned Ports lease land to private sector tenants.³⁰ This strategy could coincide well with La Grande's intentions of developing a maker-space corridor along Jefferson Street.



²⁸ Conversations would need to be conducted in accordance with Union County Zoning, Partition and Subdivision Ordinances, particularly article 18.00 associated with the La Grande and Island City UGA Overlay Zone: <u>https://union-county.org/planning/</u>

²⁹ Points Consulting based on BLI Analysis and Union County Tax Assessor data.

³⁰ Points Consulting county based on review of Port websites as of July 2023.

Many early-stage businesses need flex-space but do not have the cash for a long-term lease or for purchasing a building. This could also be deployed in combination with a co-working space and/or business incubator model. If successful, such an establishment could also serve to spur further demand for industrial lands, as these businesses grow and expand. The starting point of this action would require finding suitable property that could be purchased, renovated, and managed by the City's economic development department.

Oregon's HB 2734, passed in 2015, provides one possible avenue for the City of La Grande to acquire under or unused industrial lands for redevelopment. Specifically, the legislation deals with brownfield properties with contamination issues. Though such properties may be limited or come with some expense, opportunities could arise particularly related to decommissioned gas stations and former industrial sites. The University of Oregon published a helpful white paper on this topic, *Lots of Opportunity: Using Oregon's Land Banking Legislation to Spur Brownfield Development*, that provides guidance related to strategies, funding, and local governance issues.³¹ This process has been utilized in Clackamas County in 2019, published in the Business Plan for the Clackamas County Land Bank Authority.³²

Private Sector Development Spurred by Market Forces: The seeming intractability of private landowners to either sell or develop parcels in strategic locations is an ongoing challenge for the City of La Grande. This is a common issue for communities outside of metropolitan areas. Properties can be more difficult to develop (or redevelop) because they are owned by people who are not accustomed to high-stakes real estate transactions. Furthermore, they are often tied up in estates or trusts with numerous decision makers who may have differing priorities. Though difficult in the short-run, so long as economic development is progressing in a positive direction, market forces do tend to soften landowners' perspectives in the long-run. The economic concept of first-movers' advantage helps describe these situations. An opportunity to provide a productive real estate asset map currently exists, but due to the relatively small pool of people in the market, it has yet to be exploited. One or two real estate developers will be the first to make a move but when other landowners see the feasibility and profitability of their projects, they often follow suit. As mentioned, this does not happen overnight and often may take a new generation of decision makers to take advantage of the opportunities. The investments and strategies in the aforementioned recommendations could be part of the catalyst for creating a more lucrative real estate market for such investors.

Appendix A: Supplementary Data

Census Profile

The profile of La Grande put out by the US Census Bureau states that the city has an overall area of 4.61 square miles, 0.03 square miles of which is water. North of La Grande is Mount Emily, and northeast of La Grande is Island City, a city smaller than La Grande (2020 population being 1,144).

³² Clackamas County CCLBA Business Plan, <u>https://www.clackamas.us/meetings/bcc/presentation/2019-04-09-2</u>.



³¹ Kelsey, Zlevor, Lots of Opportunity: Using Oregon's Land Banking Legislation to Spur Brownfield Redevelopment, (2016) <u>https://scholarsbank.uoregon.edu/xmlui/handle/1794/19955</u>.

	2000 Census	2010 Census	2020 Census
People	12,327	13,082	13,026
Households	5,124	5,395	5,378
Housing Units	5,483	5,794	5,843
Families	2,982	3,073	3,275
Population Density	2,833.5/sq mile	2656.3/sq mile.	
Housing Density	1,260.3/sq mile	1.265.1/sq mile.	

Source: United States Census Bureau, 2023.

La Grande 2019 Housing Needs Analysis

According to projections, La Grande's population is expected to grow at a rate of 0.45% annually for the next 20 years, resulting in an increase of more than 1,392 people. To accommodate this growth, the city will need to add 795 new housing units, with 42% of the demand being for single-family homes, 45% for a combination of townhouses, apartments, and other multi-unit residences, and 13% for manufactured homes and other housing types.

The number of low-income households in La Grande, which are defined as those earning 80% or less than the median family income for Union County, represents over 50% of all households. Additionally, almost one out of every four households who rent their homes spend more than half of their income on housing costs.

Currently, La Grande has a waitlist of six months for affordable housing and a very low vacancy rate of less than 5% for high-quality rental apartments. Despite this, the analysis of housing needs indicates that the city's UGB is sufficient to meet future housing demands.

However, based on an evaluation of projected incomes and housing costs, it will be necessary for La Grande to consider rezoning lower-density residential land to high-density residential land in suitable areas.

Union County Economic Development Corporation, Business Retention & Expansion Program 2011/2012: Business Visitation Summary Report The BR&E Program's initial focus is gathering critical and necessary baseline data and information from the local business community to support the development of strategies and programs that directly assist business in Union County. The baseline data and information, used to measure changes identified in subsequent survey activity, enhances local knowledge of the economy and local awareness of resources needed to support local business.

The BR&E business visitation and survey task force identified 48 businesses in Union County to be contacted and visited in 2011. Of the 48, 37 (77%) gave their time to sit with a BR&E interview team and complete the survey.

Summary of Interview Findings:



- Local firms have had mixed experiences with sales of goods/services over the past three years, and going forward, firms are optimistic that the local economy will improve or at least remain stable in terms of sales.
- Firms are aware of emerging technologies and market forces that affect their business, and they are taking steps to address these challenges.
- Most of the firms interviewed make most of their sales in the "Local" and "Regional" markets, and they see the growth of businesses and population in Union County as important factors for their future success and growth.
- Most of the firms interviewed only have a small percentage of sales via the internet, and they do not use the internet significantly to purchase goods and services.
- Local firms expect to restore lost jobs and add new jobs over the next three years, but
 recruitment of skilled workers is a challenge due to factors such as distance from metro areas,
 lower wages, and limited opportunities for advancement. The lack of trade sector vocational
 training programs in Union County also exacerbates this issue.
- The advantages of doing business in Union County cited by the interviewed firms include the location of La Grande/Union County as the "Hub of NE Oregon," connectivity to I-84 in both east and west directions, and quality of life.
- Disadvantages of doing business in Union County cited by the interviewed firms include the lack of growth, distance to metro markets, difficulty in recruiting skilled workers, and limited availability of local vocational training programs.

In the past 3 years, 46 percent of firms interviewed stated there was an increase in sales, with an average increase of 21%. Sales decreased by 43% with an average decrease of 31%. 11% of businesses reported no change in the past three years.

In the future 3 years, 65% of businesses were optimistic about an increase in sales, with 16% estimating no change. 14% did not report on this metric, and 5% assume a decrease. The expectation of economic recovery was 8% for the next three years.

Market Technology and Emerging Forces

- 70% of the respondent firms acknowledged that emerging technologies or market forces would affect their businesses.
- The most frequently mentioned impacts on businesses were the rapid change in internet usage, social networking, and advanced software, as well as technological advances in equipment and machinery.
- Other impacts included the state of the general economy, new competition from local, regional, national, and international sources, customer preferences, and the need to expand one's market reach with new products/services and/or entering new geographic areas.
- Regarding the nature of the impact of these forces on local businesses, the respondents had a mildly positive perspective.
- 38% of respondents saw a positive impact on production, while only 8% saw a negative impact on production.



- 43% of respondents saw an impact on sales, with 27% being positive and 16% being negative.
- Companies were asked about the geographic location of their goods and services.
- 21 companies interviewed (57%) use the internet to buy goods and supplies.
- For 11 companies, internet purchases account for 15% or less of their total purchases.
- The other 10 companies report that 25% to 99% of their purchases are made online, with an average of about 73% for this group of companies.
- The most frequently purchased goods and services in Union County are office supplies and maintenance items and services, mentioned by 60% of the companies surveyed.
- Almost half of the respondents (49%) also purchase vehicles, servicing, and fuel.
- Some companies obtain other goods and services locally, such as machining and welding services, parts and shop supplies, accounting, payroll, and billing services, shipping, and food. These were mentioned by at least one company.
- Firms were asked to identify potential businesses to target for recruitment to Union County. Though a small percentage responded, these included a high response rate from the manufacturing sector. Most firms responded with the need for more jobs and people, but other responses included construction, steel fabrication, cabinet manufacturing, print shops and laser cutting.
- 37 companies reported employment data, at 3,420 people employed, and 3,479 cumulative employed in the past 3 years. The prediction for the next three years is 3,699.
- 49% of the firms report that they have a peak season for employment, with nearly all being summer, occasionally combined with spring or fall. 70% of the firms report that for any aspect of business, there is no outsourcing outside of the region.
- 78% reported that there were no problems with employee turnover, and 16% reported facing such issues. The reasons cited for employee turnover were drug and alcohol use, attendance problems, and the need to acquire or maintain a commercial driver's license. Notably, housing was not identified as a contributing factor to employee turnover.
- Expansion:
- 76% of the firms said they have enough owned or leased property at their current site to accommodate expansion.
- 22% of the firms reported they don't have enough space at their present location for expansion.
- 68% of the firms have adequate property within Union County to facilitate expansion.
- 24% of firms that had surplus property or buildings responded that they would be willing to sell it as a surplus.
- The biggest reported challenges for building improvements are permitting, zone variances, city and county planning, new local vendors, and design challenges.
- None of the interviewed firms report their intention to close.



Appendix B: Zoning Code Definitions

The following tables summarize the intent and the desired characteristics for the Commercial and Industrial Zoning Districts outlined in the La Grande Zoning Code.

2.2.007 – "RP" Residential Professional Zone

Intent	The purpose of the "R-P" Residential Professional zone is to provide for a desirable mixing of residential land uses with professional office uses in possible close	
	proximity to adjacent residential areas.	
Permitted Uses	Single-family, duplex dwellings	
Conditional Uses	Lodging facilities- limited to bed and breakfast inns and planned unit development	
Min Lot Size	One acre	
Residential Density	One single-family or duplex dwelling unit per lot	
Lot Coverage		
Setbacks (F,R,S,C) ³³	Fifteen feet, fifteen feet, five feet, fifteen feet	
Height	Thirty-five feet	
Parking Requirements	One and one-half spaces per dwelling unit for multiple family and one space per	
	each single family and duplex unit	

2.2.008 - "CB" Central Business Zone

Intent	The purpose of this zone is to provide for the development of intensive consumer
	services and retail commercial activities in the central core area of the City.
Permitted Uses	Administrative & professional services, retail, other services
Conditional Uses	Automotive & equipment, community education, community recreation, religious
	assembly
Min Lot Size	No minimum required lot area
Lot Coverage	
Setbacks (F,R,S,C)	No required minimum, no required minimum unless abutting an alley or a
	residential zone, no required minimum unless abutting a residential zone or an R-P
	zone, fifteen feet
Height	Sixty feet
Parking Requirements	One space for each 200 square feet of net floor area, plus one space for every two
	employees

2.2.009 – "GC" General Commercial Zone

Intent	The purpose of this zone is to provide the full range of retail goods and services serving a large area which normally requires a large space for development.
Permitted Uses	Retail, administrative & professional services, automotive & equipment, food & beverage
Conditional Uses	Animal sales and services, lodging: campgrounds, resorts & emergency shelters
Min Lot Size	Two thousand five hundred square feet
Lot Coverage	
Setbacks (F,R,S,C)	No required minimum, no required minimum unless abutting an alley or a residential zone, no required minimum unless abutting a residential zone or an R-P zone, fifteen feet

³³ "F, R, S, and C" refer to setbacks for front yards, rear yards, side yards, and corner lots.



Height	Fifty feet
Parking Requirements	One space for each 400 square feet of gross floor area devoted to retail sales plus
	one space for each employee, or twenty spaces plus one space for each 400 square
	feet of gross floor area devoted to retail sales in excess of 5,000 square feet plus
	one space for each employee and employer if over 5,000 square feet of floor area

2.2.010 – "IC" Interchange Commercial Zone

Intent	The purpose of this zone is to provide commercial services and goods in places conveniently and safely accessible to highways.
Permitted Uses	Accessory structures, automotive & equipment, fuel sales, lodging: motels, hotels, and bed & breakfasts
Conditional Uses	Extensive impact services & utilities, lodging: campground and resort, religious assembly
Min Lot Size	Two thousand five hundred square feet
Lot Coverage	
Setbacks (F,R,S,C)	No required minimum, no required minimum unless abutting an alley or a residential zone, no required minimum unless abutting a residential zone or an R-P zone, fifteen feet
Height	Fifty feet
Parking Requirements	One space for each 800 square feet of gross floor area plus one space for each employee and employer

2.2.011 – "I1" Light Industrial

U	
Intent	The purpose of this zone is to provide for areas where manufacturing, storage,
	sorting and wholesaling distribution can be undertaken in close proximity to one
	another without encroaching upon the character of the adjacent land uses.
Permitted Uses	Accessory structures, automotive & equipment, general industrial, wholesaling
Conditional Uses	Agricultural supplies & services, animal sales & services, building maintenance
	services
Min Lot Size	No minimum required
Lot Coverage	
Setbacks (F,R,S,C)	No required minimum, no required minimum unless abutting an alley or a
	residential zone, no required minimum unless abutting a residential zone or an R-P
	zone, fifteen feet
Height	Fifty feet
Parking Requirements	One space for each 800 square feet of gross floor area plus one space for each
- ·	employee and employer

2.2.012 – "I-2" Heavy Industrial

Intent	The purpose of this zone is to provide for areas where large areas of land are needed for the fabrication, processing, and movements of raw materials and where the potential impacts of noise, odor, vibration, glare, and/or heat are least likely to affect adjacent land uses.
Permitted Uses	Accessory structures, automotive & equipment, general industrial, heavy industrial
Conditional Uses	Animal sales & services, communications services, research services
Min Lot Size	No minimum required
Lot Coverage	



Setbacks (F,R,S,C)	No required minimum, no required minimum unless abutting an alley or a residential zone, no required minimum unless abutting a residential zone or an R-P zone, fifteen feet
Height	Sixty feet
Parking Requirements	One space for each 800 square feet of gross floor area plus one space for each employee and employer

2.2.013 – "PF" Public Facilities Zone

Intent	The purpose of this zone is to provide areas primarily for the location and establishment of facilities which are maintained in public and quasi-public ownership and which utilize relatively large areas of land.
Permitted Uses	Cemeteries, civic administrative services, community education, community recreation, cultural exhibits & library services
Conditional Uses	Animal sales & services, medical services, postal services
Min Lot Size	No minimum required
Lot Coverage	
Setbacks (F,R,S,C)	None required with the exception of matching the residential setback required if abutting a residential zone
Height	Thirty-five feet with a maximum of sixty feet when accommodating for residential zone setback
Parking Requirements	Five spaces per classroom, plus one space for every two employees, plus one space per each fleet vehicle, plus the requirements for public assembly

2.2.014 – "BP" Business Park Zone

Intent	The purpose of this zone is to provide areas for the establishment of light manufacturing and warehousing uses in a park-like setting, with flexibility for siting of certain commercial/office uses where appropriate.
Permitted Uses	Accessory structures, administrative & professional services, building maintenance services, business equipment sales & services, general industrial
Conditional Uses	Extensive impact services & utilities – limited to substations and electrical generation facilities
Min Lot Size	One half acre for lots intended primarily for commercial or office use and one acre for lots intended primarily for industrial or warehouse use
Lot Coverage	
Setbacks (F,R,S,C)	No required minimum, no required minimum unless abutting an alley or a residential zone, no required minimum unless abutting a residential zone or an R-P zone, fifteen feet
Height	Sixty feet
Parking Requirements	One space for every two employees, or not less than one space for each five hundred square feet of gross floor area, plus one space for each fleet vehicle

2.2.015 – "MS" Medical Services

Intent		The purpose of this zone is to provide for the expansion and establishment of hospitals, health services, medical offices and associated medical residential facilities.
Permittee	l Uses	Medical services – hospitals, medical clinics, dental clinics, etc., group care residential, accessory structures



Conditional Uses	Eating & drinking establishments – limited to cafes or cafeterias, extensive impact services & utilities – limited to fire stations, ambulance services, helistops
Min Lot Size	No minimum required
Lot Coverage	
Setbacks (F,R,S,C)	None specified
Height	Not specified
Parking Requirements	One space for each doctor and each employee plus one space for each 300 square
	feet of gross floor area

÷*'



Appendix C: Parcel Details for Redevelopable and Vacant Lands

The following tables contain material details for the parcels in La Grande that qualify as vacant or redevelopable. Lists are rank-ordered from largest amount of buildable land to smallest. Any parcel with less than one net buildable acre of space is excluded from this table. The arithmetic behind reductions due to environmental or physical development constraints is excluded in order to conserve page space. Also, the lists exclude ownership information in order to protect the confidentiality of private landowners. Such details are available via the Union County Tax Assessors office, if required for further research.

Map Location (Section, Township, Range)	Tax Lot	Zoning District	Gross Acreage	Total Buildable Acres
03S38E23	100	I-2	117.5	117.5
03S38E23	1400	I-2	87.2	87.2
03S38E16B	100	BP	49.9	19.0
03S38E	8000	I-2	9.9	9.9
03S38E16AC	100	BP	5.4	5.4
03S38E16BD	300	BP	6.3	4.4
03S38E16AC	500	BP	4.2	4.2
03S38E16AC	200	BP	3.9	3.9
03S38E15	1100	I-2	10.0	3.1
03S38E16AC	600	BP	4.2	2.2
03S38E23	1501	I-2	2.0	2.0

Table 20: Vacant Industrial Parcels in La Grande

Source: Nexus Planning Services using Union County Tax Assessor's Office Data

Table 21: Redevelopable Industrial Parcels in La Grande

Map Location (Section, Township, Range)	Tax Lot	Zoning District	Gross Acreage	Total Buildable Acres
03S38E23	1500	I-2	45.9	32.1
03S38E08AD	101	I-1	2.0	1.9
03S38E05CD	6200	I-1	1.4	1.4

Source: Nexus Planning Services using Union County Tax Assessor's Office Data

Table 22: Vacant Commercial Parcels in La Grande

Map Location (Section, Township, Range)	Tax Lot	Zoning District	Gross Acreage	Total Buildable Acres
03S38E04AB	100	GC	11.6	11.3
03S38E04	10800	GC	4.0	4.0
03S38E04	9802	GC	3.0	3.0
03S38E04CA	1301	GC	2.4	2.4



03S38E04	9801	GC	1.9	1.9
03S38E04BD	2902	GC	1.7	1.7
03S38E04CC	601	GC	1.7	1.6
03S38E04CA	1700	GC	1.5	1.5
03S38E04CA	600	IC	1.4	1.4
03S38E04DC	703	GC	1.2	1.2
03S38E04CA	1400	GC	1.3	1.2
03S38E04DC	702	GC	1.2	1.2
03S38E08DA	1201	GC	1.0	1.0

Source: Nexus Planning Services using Union County Tax Assessor's Office Data

Table 23: Redevelopable Commercial Parcels in La Grande

Map Location (Section, Township, Range)	Tax Lot	Zoning District	Gross Acreage	Total Buildable Acres
03S38E08AB	6600	GC	2.1	2.1
03S38E08DA	500	GC	1.2	1.2
03S38E08DA	1200	GC	1.1	1.1
03S38E08DA	1500	GC	1.0	1.0

Source: Nexus Planning Services using Union County Tax Assessor's Office Data



Appendix D: Full Size Maps of La Grande Vacant and Redevelopable Lands

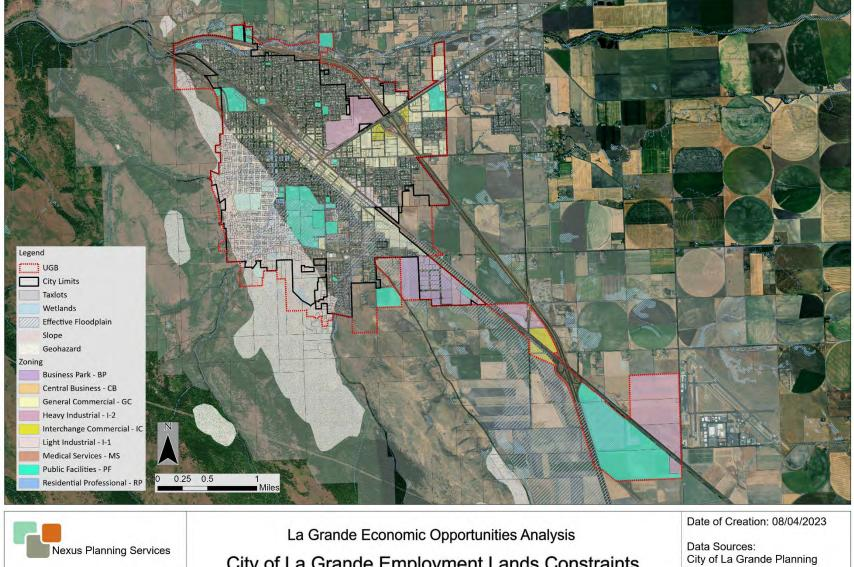
The following pages contains these maps in the following order:

- City of La Grande Employment Lands Zoning
- City of La Grande Employment Lands Constraints
- City of La Grande, Buildable Employment Lands Inventory (All Employment Zones)
- City of La Grande, Buildable Employment Lands Inventory (Commercial/Industrial)
- City of La Grande, Buildable Lands Inventory (Large Lots, >10 Acres)
- City of La Grande, Buildable Lands Inventory (Medium Lots, 2-10 Acres)
- City of La Grande, Buildable Lands Inventory (Small Lots, 1-2 Acres)





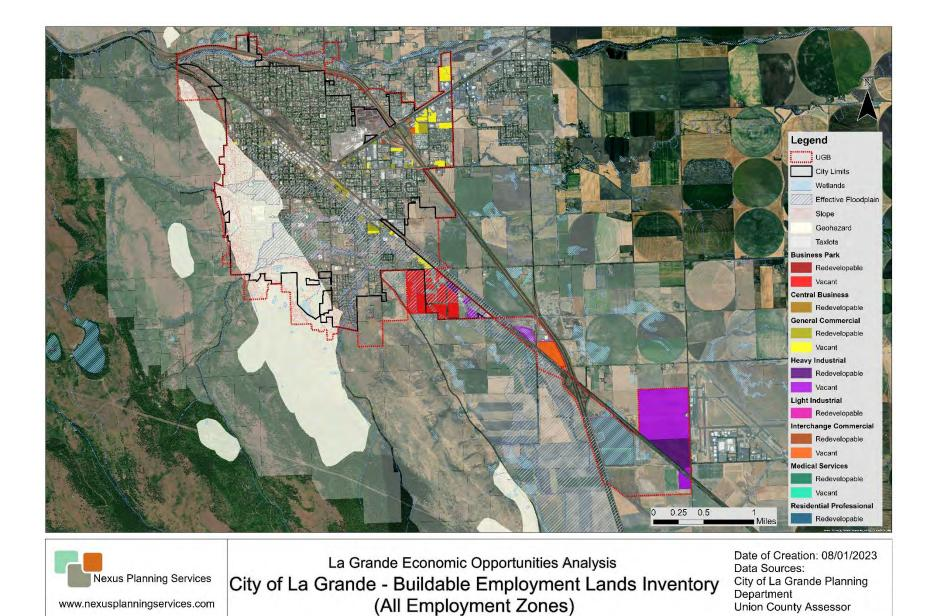
Department Union County Assessor

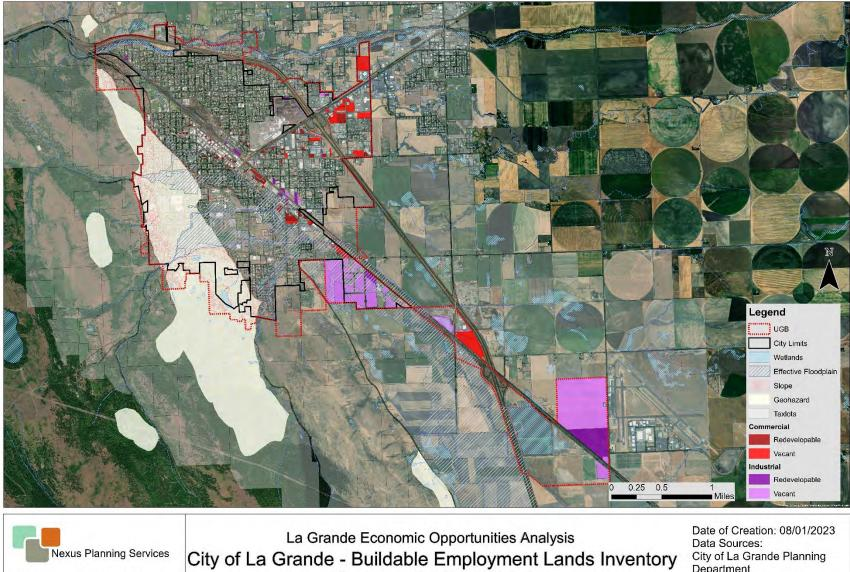


www.nexusplanningservices.com

City of La Grande Employment Lands Constraints

City of La Grande Planning Department Union County Assessor

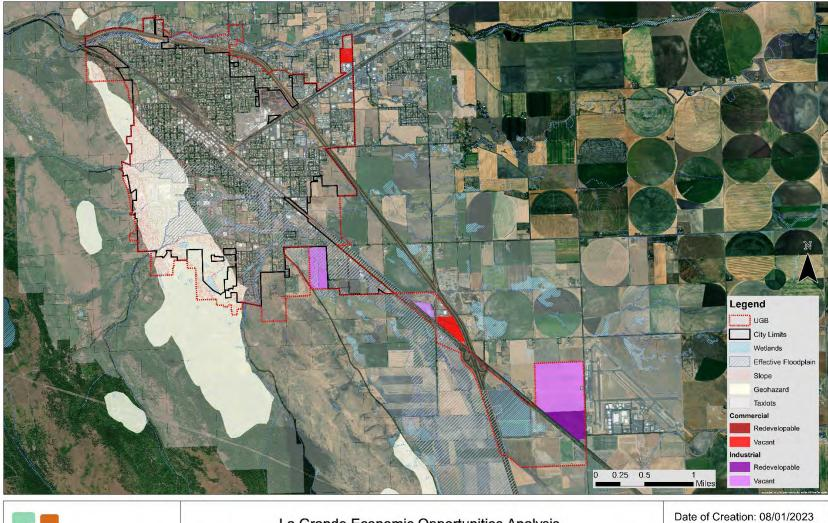




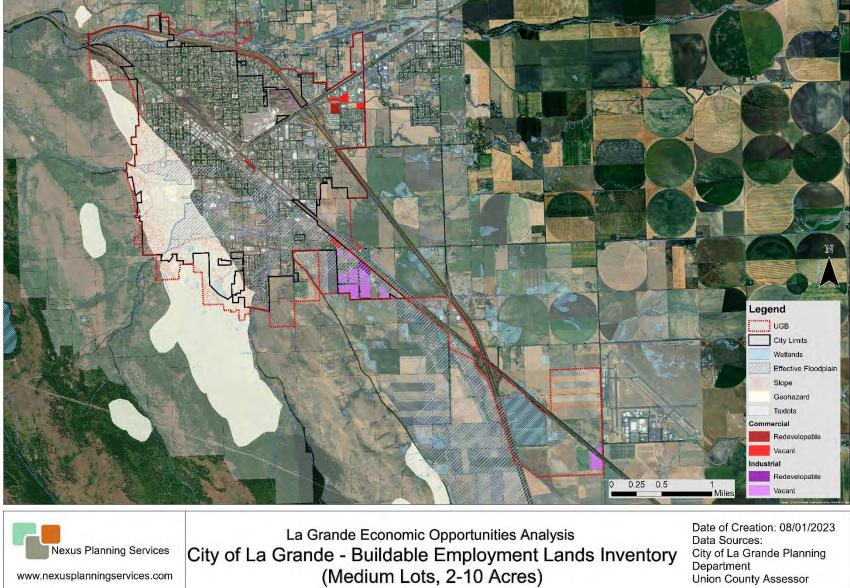
(Commercial / Industrial)

www.nexusplanningservices.com

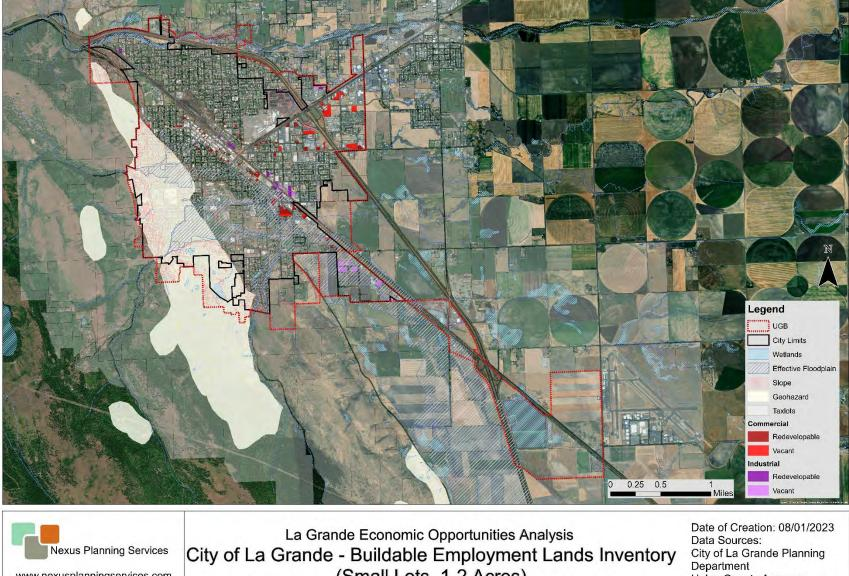
City of La Grande Planning Department Union County Assessor



which the second second states and the second se	La Grande Economic Opportunities Analysis City of La Grande - Buildable Employment Lands Inventory	Department
www.nexusplanningservices.com	(Large Lots, >10 Acres)	Union County Assessor



Union County Assessor



www.nexusplanningservices.com

(Small Lots, 1-2 Acres)

Union County Assessor

EXHIBIT B

LAND DEVELOPMENT CODE ORDINANCE 3266, SERIES 2023 ARTICLE 8.9 – COMPREHENSIVE PLAN DOCUMENT AMENDMENT SECTION 8.9.003 – REVIEW CRITERIA

A proposed Land Development Code Amendment shall be approved if the reviewing authority finds: (A) That the proposed amendment is in compliance with Oregon Planning Goals; (B) That the proposed amendment is in conformance with the policies of the Comprehensive Plan; and, (C) That the proposed amendment is supported by specific studies or other factual information which documents the public need for the amendment.

A. Statewide Planning Goals

The Goal 9 chapter of the City of La Grande comprehensive plan was last updated in 2009. Since that time, La Grande has been fortunate in seeing a number of commercial projects come to fruition which has resulted in a significant decrease in available commercial sites for new development. Over the past 10-15 years, significant projects have included the development of several large commercial parcels along Island Avenue (Hwy 82), Mulholland Drive and May Lane to support new or expanding businesses such as Starbucks, Banner Bank, Napa Auto Parts, Commercial Tire, Hampton Inn Suites and Miller's Home Center. In addition to these, a number of smaller infill projects have also occurred throughout the City. As a result of these projects, the City's current Goal 9 commercial and industrial land needs analysis is no longer up to date with accurate data. Additionally, the vacant commercial land inventory has been reduced to critical levels with a very limited supply of land available for both new business recruitment and the expansion of existing local businesses, which warrants updating the Goal 9 chapter of the comprehensive plan.

The City finds that only Statewide Planning Goal 1, Goal 2 and Goal 9 are directly applicable to the proposed amendments, as these goals address procedural requirement for the adoption process which provide citizens the opportunity to participate in the amendment process and requires that all decision shall be made on a factual basis.

1. STATEWIDE PLANNING GOAL 1 – CITIZEN INVOLVEMENT

To develop a citizen involvement program that insures the opportunity for citizens to be involved in all phases of the planning process.

The citizen involvement program shall incorporate the following components:

- 1. Citizen Involvement To provide for widespread citizen involvement.
- 2. Communication To assure effective two-way communication with citizens.
- 3. Citizen Influence To provide the opportunity for citizens to be involved in all phases of the planning process.
- 4. Technical Information To assure that technical information is available in an understandable form.
- 5. Feedback Mechanisms To assure that citizens will receive a response from policy-makers.
- 6. Financial Support To insure funding for the citizen involvement program.

Finding: The City of La Grande has an established and adopted citizen involvement program that includes providing mailed notice to the owners of every property within the City of La Grande and its Urban Growth Boundary. The City has reached out and interviewed several stakeholders in the community, and held work sessions before the planning commission, urban

renewal advisory commission and city council, that were advertised and open to the public. Citizens have had several opportunities to learn about the proposed amendments and engage in the process of drafting the proposed amendments. The adoption process includes six (6) public hearings; three (3) before the City of La Grande and three (3) before Union County. All City of La Grande meetings are open to the public for participation in-person or virtually. Additionally, all meetings are held via Zoom meetings and broadcast live on the City Manager's Facebook page. All meeting materials are made available for electronic download, free of charge, from the City of La Grande Planning Division website. Printed copies are available for viewing or purchase, upon request, at the Planning Division office. All interested citizens have had the opportunity to participate in all phases of the process and submit written comments, up until 5:00 p.m. on the date of the meetings. Such comments are or will be read into the record during the public comment period of the meeting. The City of La Grande Planning Commission and/or City Council have or will respond to comments during their deliberations and decision making.

2. STATEWIDE PLANNING GOAL 2 – LAND USE PLANNING

To establish a land use planning process and policy frameworks as a basis for all decision and actions related to use of land and to assure an adequate factual base for such decisions and actions.

All land-use plans and implementation ordinances shall be adopted by the governing body after public hearing and shall be reviewed and, as needed, revised on a periodic cycle to take into account changing public policies and circumstances, in accord with a schedule set forth in the plan. Opportunities shall be provided for review and comment by citizens and affected governmental units during preparation, review and revision of plans and implementation ordinances.

Finding: For this Statewide Planning Goal, the proposed Goal 9 comprehensive plan amendments address changes in the conditions or circumstances within the City of La Grande as it relates to economic development, available land supply and needed lands.

To address the available land supply shortage, the City proactively decided in 2022 to move forward with a self-funded Goal 9 economic opportunities analysis to evaluate the City's existing commercial and industrial land inventory, to forecast the next 20-year economic growth and land need and to update the Goal 9 Economic Development chapter of the La Grande Comprehensive Plan. In February 2023, the City contracted with Points Consulting & Nexus Planning Services to conduct a Goal 9 economic opportunities analysis and buildable lands inventory (Goal 9 EOA).

The 2023 Goal 9 EOA identifies La Grande having an employment growth in the range of 470 and 760 jobs over the next twenty-years (2023-2043), resulting in net job growth of +7.5% to +12%. Based solely on future employment growth, by 2043 La Grande will require: 31 additional acres of industrial lands and 28 additional acres of commercial lands. Taking other qualitative factors into consideration, such as characteristics of parcel sizes and shapes, locations and geographic proximity to each other, site availability-willing sellers, and other factors, the Goal 9 EOA identifies a greater demand a need of +121 acres of industrial zoned land and +63 acres of commercially zoned land

To ensure that different business types are accommodated, the Goal 9 EOA identifies land uses being divided according to appropriate zoning districts. *The identified 184 acres could result in between 48 and 88 additional lots spread across a variety of districts as follows:*

District Type	Acreage Range	Gross Acreage	High-End Lots	Low-End Lots
General Commercial (GC)	0.5 – 1	15.8	32	16
Interchange Commercial (IC) or Other Low- Intensity Commercial	1.3 - 2.2	47.4	38	22
Light Industrial (I-1)	4.5 - 7.5	48.3	11	6
Heavy Industrial (I-2)	20 - 50	66.4	3	1
Business Park (BP)	1.5 - 2.5	6.0	4	2
Grand Total		183.9	88	48

Required Lot Sizes for Additional Industrial & Commercial Lands

The full Economic Opportunities Analysis is provided in Exhibit a of this Decision Order.

In addition to the Goal 9 EOA, the City's urban renewal advisory commission, economic development director, community development director and city manager met to discuss and update the goals and policies provided in the Goal 9 chapter of the comprehensive plan. The City's economic development vision has slightly changed over the years, which warranted a few updates to the goals and policies.

Based on the above, the Planning Commission and City Council's decision to amend the comprehensive plan is being made on a factual basis, consistent with Statewide Planning Goal 2.

3. STATEWIDE PLANNING GOAL 9 – ECONOMIC DEVELOPMENT

To provide adequate opportunities throughout the state for a variety of economic activities vital to the health, welfare, and prosperity of Oregon's citizens.

Finding: This Statewide Planning Goal establishes State guidelines for developing Comprehensive Plans, which includes longer range planning efforts to ensure that the City has evaluated the local economic patterns and other characteristics, has sufficient commercial and industrial lands to meet is current and future needs, and established policies to guide economic development decisions.

The proposed amendments are entirely focused on Goal 9 and ensuring that the City is complying with the short and long range planning requirements provided in Oregon Administrative Rule (OAR) 660, Division 9. The methodology used for forecasting and developing the Goal 9 EOA, along with the conclusions are discussed in the full EOA in Exhibit A of this report and are believed to be in conformance with OAR 660, Division9.

B. City of La Grande Comprehensive Plan

1. <u>COMPREHENSIVE PLAN GOAL 1 – CITIZEN INVOLVEMENT</u>

Goal Statement - To develop a citizen involvement program that insures the opportunity for citizens to be involved in all phases of the planning process.

Policy 1 – The City of La Grande shall strive to provide for widespread citizen involvement, especially in its land use planning process.

Policy 2 – The City of La Grande shall strive to assure effective two-way communication with citizens.

Policy 3 – The City of La Grande shall strive to provide the opportunity for citizens to be involved in all phases of the planning process.

Policy 4 – The City of La Grande shall strive to assure that technical information is available in an understandable form.

Policy 5 – The City of La Grande shall strive to assure that citizens will receive a response from policy-makers

Policy 8 – That the City of La Grande continue efforts to upgrade its web site to include land use information including, but not limited to: Comprehensive Plan, implementation ordinances, meeting agendas, meeting minutes, staff reports, hearing notices, land use maps, special events and opportunities to serve on committees or commissions.

Policy 10 – That the City of La Grande produce printed materials that will enable citizens to understand technical aspects of the land use planning program and make such materials readily available to the public.

Policy 12 – That the City of La Grande continue to provide all citizens who participate in the land use process with a copy of the final decision and findings.

<u>Finding</u>: The City of La Grande Comprehensive Plan, Goal 1, includes 14 policies that address citizen involvement. The policies listed above focus on public engagement and participation in the public hearing process. The remaining goals focus on the City's overall public involvement program and ensuring to ensure that it includes a Citizen Involvement Committee, the program is funded, and that the City consider additional outreach efforts.

The City of La Grande's adopted land use process, per Chapter 9 of the Land Development Code Ordinance 3266, Series 2023, establishes the procedural requirement that implement the City public involvement program. For the above listed policies, the City has reached out and interviewed several stakeholders in the community, and held work sessions before the planning commission, urban renewal advisory commission and city council, that were advertised and open to the public. Citizens have had several opportunities to learn about the proposed amendments and engage in the process of drafting the proposed amendments.

As part of the formal public hearing and adoption process, there are six (6) public hearings; three (3) before the City of La Grande and three (3) before Union County. In preparation for these hearings, the City Planning Department provided a City-wide public notice that was mailed to the owners of all properties within the City and Urban Growth Boundary. The public notice included a link to the City's Planning Division webpage, where all meeting materials and proposed amendments were published and made available for citizens to view and download electronically

For each City public hearing, citizens are provided an opportunity to submit written comments, up until 5:00 p.m. on the public meeting date. If a citizen or commenter is not present during the hearing, their comments are read into the record during the public commenter period of the hearing. Each City hearing is live broadcasted via Facebook Live on the City Manager's Facebook page, and the Zoom meetings are electronically recorded with such recordings being available to the public any time after the meeting upon request. Additionally, the City allows citizens to attend and participate in meetings virtually upon request.

2. <u>COMPREHENSIVE PLAN GOAL 2 – LAND USE PLANNING</u>

Objective 1 - The overall goal of the La Grande Comprehensive Plan is to provide direction for achieving a safe, healthful, attractive, and workable environment for the citizens of La Grande; and,

Objective2 – To establish a land use planning process and policy framework as a basis for all decisions and actions related to use of land and to assure and adequate factual base for such decisions and actions.

Policy 1 – That planning related decisions will be made on a factual base, and that such base will be updated as base information changes, or at least every two years.

Policy 3 - That public need be established before plan changes or related requests are approved and that the burden of proof be borne by the requestor.

<u>Finding:</u> The City of La Grande Comprehensive Plan, Goal 2, includes 11 policies that address various planning related elements. Policies 1 and 3 are applicable to these proposed code

amendments which focuses on establishing a "need" for the change and that such need is based on factual information.

For the proposed comprehensive plan amendments, the initial driver was the City recognizing lost economic development opportunities as a result of a commercial land shortage or lack of choices. As a result, the City proactively decided in 2022 to move forward with a self-funded Goal 9 economic opportunities analysis to evaluate the City's existing commercial and industrial land inventory, to forecast the next 20-year economic growth and land need and to update the Goal 9 Economic Development chapter of the La Grande Comprehensive Plan. In February 2023, the City contracted with Points Consulting & Nexus Planning Services to conduct a Goal 9 economic opportunities analysis and buildable lands inventory (Goal 9 EOA), which was completed in October 2023.

The final Goal 9 EOA is provided in Exhibit A or this decision order and is based on factual data that identifies the City existing conditions and 20-year economic needs forecast, consistent with the City's comprehensive plan and Statewide Planning Goal 2

3. COMPREHENSIVE PLAN GOAL 9 - ECONOMIC DEVELPOMENT

<u>Finding:</u> The City's comprehensive plan Goal 9 has the same focus as Statewide Planning Goal 9, but in more detail. The proposed amendments are entirely focused on complying with the short and long range planning requirements provided in Oregon Administrative Rule (OAR) 660, Division 9. The methodology used for forecasting and developing the Goal 9 EOA, along with the conclusions are discussed in the full EOA in Exhibit A of this report and are believed to be in conformance with OAR 660, Division9.

In addition to the Goal 9 EOA, the City's urban renewal advisory commission, economic development director, community development director and city manager met to discuss and update the goals and policies provided in the Goal 9 chapter of the comprehensive plan. These goals and policies are intended to guide future decision to implement the Goal 9 EOA. Implementation will occur when amending land use codes and economic development programs and managing related projects.

The entire Goal 9 chapter of the comprehensive plan will be repealed and replaced with these updated goals and policies, along with the new Goal 9 EOA.

C. Specific Studies or Other Factual Information

As discussed previously, the Goal 9 chapter of the City of La Grande comprehensive plan was last updated in 2009. Since that time, La Grande has been fortunate in seeing a number of commercial projects come to fruition which has resulted in a significant decrease in available commercial sites for new development. Over the past 10-15 years, significant projects have included the development of several large commercial parcels along Island Avenue (Hwy 82), Mulholland Drive and May Lane to support new or expanding businesses such as Starbucks, Banner Bank, Napa Auto Parts, Commercial Tire, Hampton Inn Suites and Miller's Home Center. In addition to these, a number of smaller infill projects have also occurred throughout the City. As a result of these projects, the City's current Goal 9 commercial and industrial land needs analysis is no longer up to date with accurate data. Additionally, the vacant commercial land inventory has been reduced to critical levels with a very limited supply of land available for both new business recruitment and the expansion of existing local businesses, which warrants updating the Goal 9 chapter of the comprehensive plan.

CITY of LA GRANDE

COUNCIL ACTION FORM

Council Meeting Date: February 7, 2024

PRESENTER: Robert A. Strope, City Manager

<u>COUNCIL ACTION</u>: CONSIDER APPROVING INCREASE IN REFUSE COLLECTION FEES

- 1. <u>MAYOR</u>: Request Staff Report.
- 2. MAYOR: Invite Public Comments.
- 3. <u>MAYOR</u>: Invite Council Discussion.
- 4. <u>MAYOR</u>: Entertain Motion:

<u>Suggested Motion</u>: I move that the proposed Resolution increasing fees for refuse collection by Waste-Pro be Read by Title Only, Put to a Vote and Passed.

Second Reading: _____ Effective Date:

- 5. <u>MAYOR</u>: Invite Additional Council Discussion.
- 6. <u>MAYOR</u>: Ask the City Recorder to Read the Proposed Resolution by Title Only.
- 7. <u>MAYOR</u>: Ask for the Vote.

<u>EXPLANATION</u>: The City received a call and the attached letter from Darin Larvik, operator of Waste-Pro, requesting the City consider an increase in fees to be effective March 1, 2024, if approved. The requested increase is 3.4% which is in line with the CPI for 2023. The letter outlines the basis for the increase:

- Fuel was down 7% on a year over year basis
- Labor costs up 15%
- Equipment cost replacements increased with significant lag time for delivery
- Recycling to market prices decreased resulting in a decrease in revenue
- Disposal/Landfill costs are up 5%

In January, 2023, Waste-Pro requested and received a 7.1% increase. The Franchise Agreement (Ordinance 3248, Series 2020) requires increases be approved by Resolution of the City Council. The attached proposed Resolution shows the current and proposed rates in the legislative format with the current rates lined through and the proposed rates underlined. Note that new rates are rounded to the nearest \$0.05 and the increases for 300 Gallon service includes the added cost of wind stabilization rings on the containers. Mr. Larvik will be in attendance to speak to the specifics of the requested increase.

The City Manager recommends that the Council pass the proposed Resolution as presented by Staff.

Reviewed By: (Initial)		COUNCIL ACTION (Office Use Only)
City Manager	Human Resources Dept	
City Recorder	Library	 Motion Passed
Aquatics Division	Parks Department	Motion Failed;
Building Department	 Planning Department	 Action Tabled:
ED Department	 Police Department	 Vote:
Finance	Public Works Department	
Fire Department		Resolution Passed #
		Effective Date:
		Ordinance Adopted #
		First Reading:

CITY of LA GRANDE RESOLUTION NUMBER SERIES 2024

A RESOLUTION OF THE CITY COUNCIL OF THE CITY OF LA GRANDE, UNION COUNTY, OREGON, ADOPTING A HOUSEHOLD HAZARDOUS WASTE PROGRAM; AUTHORIZING A COMMINGLED CURBSIDE RECYCLING PROGRAM; ESTABLISHING FEES FOR VARIOUS REFUSE COLLECTION SERVICES, INCLUDING A FUEL COST ESCALATOR; AND REPEALING RESOLUTION NUMBER 48174829, SERIES 20222023; ALL OTHER RESOLUTIONS OR PARTS OF RESOLUTIONS IN CONFLICT HEREWITH

WHEREAS, the costs associated with the collection, transportation, and disposal of recycled materials have increased substantially due to market factors outside of the industry's control; and,

WHEREAS, the City of La Grande Solid Waste Management Ordinance provides that the Franchisee may make reasonable charges for refuse collection services, subject to approval by the City Council of the City of La Grande, Oregon; and

WHEREAS, the last increase for refuse collection services was in <u>January</u>, <u>2022</u>2023;

NOW, THEREFORE, BE IT RESOLVED, that fees for refuse collection services, inclusive of Franchise Fees where applicable, shall be and hereby are established effective on February 1, 2023 March 1, 2024, as follows:

A. <u>ROLL CARTS (separate carts for solid waste and commingled recycling)</u> 1. Every Other Week Curbside Recycling Service with:

Weekly Garbage Service Every Other Week Garbage Service Monthly Garbage Service 300 Gallon Weekly 300 Gallon Every-other-week Once per month garbage service for customers qualifying for reduced City water/sewer rates as established by Ordinance of the City Council	\$ 30.4531.50 per month \$ 25.3026.20 per month \$ 19.0019.65 per month \$ 95.85106.95 per month \$ 57.9067.70 per month \$ 12.8013.25 per month
Not at Curb/Drive In or Roll Out Fee	\$ <mark>7.50</mark> 7.80 per month
Private Roads or Drives Fee	\$ 7.50 7.80 per month

City of La Grande Resolution Number _____ Series 202<u>4</u>3 Page (2)

Β.

C.

D.

Ε.

I

A. <u>CONTAINER RATES</u> Monthly Charge:

Quantity	Pick Ups Per Week
1½ Yards 3 Yards 4 Yards 6 Yards 8 Yards 1083.801120.65 1½ Yards Every Other Week	OneTwoThree\$ -96.30107.60\$\$\$ 175.90181.90\$ 327.75338.90\$ 227.75235.50\$ 415.00429.15\$ 324.60335.65\$ 587.20607.20\$ 407.35421.20\$ 746.60772.00\$ 58.5068.50
 B. <u>DROP BOXES</u> Loose, Per Pickup: 10 Yards 20 Yards 30 Yards 40 Yards 48 Yards 	TripDisposal\$140.00144.75\$76.3778.60\$140.00144.75\$76.3778.60\$140.00144.75\$76.3778.60\$140.00144.75\$76.3778.60\$140.00144.75\$76.3778.60\$140.00144.75\$76.3778.60\$140.00144.75\$76.3778.60\$140.00144.75\$76.3778.60
Capacity Placements	\$ 72.00<u>74.45</u> Per Month Rental on 29 yd and Smaller for Permanent
Capacity Placements	\$ 89.00<u>92.05</u> Per Month Rental on 30 yd and Larger for Permanent
Permanent covers	\$ <u>113.50117.40</u> Per Month Rental for Placements with
	\$ 11.00 Per Day Demurrage After Third Day
ROLL OFF* "Compacted" Per Pick Up \$ 76.37 78.60 per ton	\$ <mark>284.00</mark> 293.70 Trip Charge plus Disposal at
*Depending upon the degre these suggested rates.	ee of difficulty, the charge may be more than
FRONT LOAD* "Compacted" Per Pick Up	\$ <mark>81.40<u>84.20</u> Plus averaged disposal weight</mark>
<u>COMMERCIAL FOOD WASTE CONTAINER</u> Weekly Service, 2 Yard Conta	ainer \$ 121.75 125.90 Monthly
COMMERCIAL RECYCLING All Principle Recyclables, 65 gallon Roll Cart	\$18.50 Monthly

City of La Grande Resolution Number _____ Series 20243 Page (3)

F. HOUSEHOLD HAZARDOUS WASTE PROGRAM (HHWP)

In September of 2006, City Garbage Service proposed the implementation of a Household Hazardous Waste Program (HHWP), providing residents with an opportunity to deposit household hazardous wastes at the Material Recovery Center at no cost during open hours of operation. A requirement of Program implementation was the adoption of the Program by all cities and counties; therefore, the Household Hazardous Waste Program was formally adopted by the City Council of the City of La Grande, Oregon, meeting in a Regular Session on September 20, 2006.

G. FUEL COST ESCALATOR

The Fuel Cost Escalator shall be calculated monthly in the following manner:

- 1. <u>Transfer Station</u>: Surcharge as a lump sum from Waste Pro = \$_____
- 2. <u>Collection</u>: Gallons consumed x OPIS (Oil Price Information Service), less \$3.00, base = \$_____
- 3. <u>Transfer Station plus Collection divided by Monthly Sales</u> = Amount of Surcharge

PASSED and EFFECTIVE ON this <u>Fourth (4th)</u> <u>Seventh (7th)</u> day of <u>JanuaryFebruary</u>, 20243, by _____ (___) of _____ (___) Councilors present and voting in the affirmative.

Justin B. Rock, Mayor

David Glabe, Mayor Pro Tem

Corrine Dutto, Councilor

Nicole Howard, Councilor

Molly King, Councilor

Mary Ann Miesner, Councilor

Denise Wheeler, Councilor

ATTEST:

City of La Grande Resolution Number _____ Series 202<u>4</u>3 Page (4)

City Recorder

CITY of LA GRANDE RESOLUTION NUMBER SERIES 2024

A RESOLUTION OF THE CITY COUNCIL OF THE CITY OF LA GRANDE, UNION COUNTY, OREGON, ADOPTING A HOUSEHOLD HAZARDOUS WASTE PROGRAM; AUTHORIZING A COMMINGLED CURBSIDE RECYCLING PROGRAM; ESTABLISHING FEES FOR VARIOUS REFUSE COLLECTION SERVICES, INCLUDING A FUEL COST ESCALATOR; AND REPEALING RESOLUTION NUMBER 4829, SERIES 2023; ALL OTHER RESOLUTIONS OR PARTS OF RESOLUTIONS IN CONFLICT HEREWITH

WHEREAS, the costs associated with the collection, transportation, and disposal of recycled materials have increased substantially due to market factors outside of the industry's control; and,

WHEREAS, the City of La Grande Solid Waste Management Ordinance provides that the Franchisee may make reasonable charges for refuse collection services, subject to approval by the City Council of the City of La Grande, Oregon; and

WHEREAS, the last increase for refuse collection services was in January, 2023;

NOW, THEREFORE, BE IT RESOLVED, that fees for refuse collection services, inclusive of Franchise Fees where applicable, shall be and hereby are established effective on March 1, 2024, as follows:

A. <u>ROLL CARTS (separate carts for solid waste and commingled recycling)</u> 1. Every Other Week Curbside Recycling Service with:

Weekly Garbage Service Every Other Week Garbage Service Monthly Garbage Service 300 Gallon Weekly 300 Gallon Every-other-week	\$ 31.50 per month \$ 26.20 per month \$ 19.65 per month \$ 106.95 per month \$ 67.70 per month
Once per month garbage service for customers qualifying for reduced City water/sewer rates as established by Ordinance of the City Council	\$ 13.25 per month
Not at Curb/Drive In or Roll Out Fee	\$ 7.80 per month
Private Roads or Drives Fee	\$ 7.80 per month

City of La Grande Resolution Number _____ Series 2024 Page (2)

A. <u>CONTAINER RATES</u> Monthly Charge:

<u>Quantity</u>	<u>Pick</u>	Ups Per Week	
	<u>One</u>	<u>Two</u>	<u>Three</u>
1 ¹ ⁄ ₂ Yards	\$ 107.60		
3 Yards	\$ 181.90	\$ 338.90	
4 Yards	\$ 235.50	\$ 429.15	
6 Yards	\$ 335.65	\$ 607.20	
8 Yards	\$ 421.20	\$ 772.00	\$ 1120.65
1 ¹ / ₂ Yards Every Other Week	\$ 68.50		

B. DROP BOXES

Loose, Per Pickup:

10 Yards	<u>Trip</u> \$144.75	<u>Disposal</u> \$78.60 per ton
20 Yards	\$144.75	\$78.60 per ton
30 Yards	\$144.75	\$78.60 per ton
40 Yards	\$144.75	\$78.60 per ton
48 Yards	\$144.75	\$78.60 per ton

\$ 74.45 Per Month Rental on 29 yd Capacity and Smaller for Permanent Placements

\$ 92.05 Per Month Rental on 30 yd Capacity and Larger for Permanent Placements

\$ 117.40 Per Month Rental for Permanent Placements with covers

\$ 11.00 Per Day Demurrage After Third Day

B. ROLL OFF*

"Compacted" Per Pick Up \$293.70 Trip Charge plus Disposal at \$78.60 per ton

*Depending upon the degree of difficulty, the charge may be more than these suggested rates.

C. FRONT LOAD* "Compacted" Per Pick Up \$84.20 Plus averaged disposal weight

- D. COMMERCIAL FOOD WASTE CONTAINER Weekly Service, 2 Yard Container \$ 125.90 Monthly
- E. <u>COMMERCIAL RECYCLING</u> All Principle Recyclables, \$18.50 Monthly 65 gallon Roll Cart

F. HOUSEHOLD HAZARDOUS WASTE PROGRAM (HHWP)

In September of 2006, City Garbage Service proposed the implementation of a Household Hazardous Waste Program (HHWP), providing residents with an opportunity to deposit household hazardous wastes at the Material Recovery Center at no cost during open hours of operation. A requirement of Program implementation was the adoption of the Program City of La Grande Resolution Number _____ Series 2024 Page (3)

by all cities and counties; therefore, the Household Hazardous Waste Program was formally adopted by the City Council of the City of La Grande, Oregon, meeting in a Regular Session on September 20, 2006.

G. FUEL COST ESCALATOR

The Fuel Cost Escalator shall be calculated monthly in the following manner:

- 1. <u>Transfer Station</u>: Surcharge as a lump sum from Waste Pro = \$_____
- 2. <u>Collection</u>: Gallons consumed x OPIS (Oil Price Information Service), less \$3.00, base = \$_____
- 3. <u>Transfer Station plus Collection divided by Monthly Sales</u> = Amount of Surcharge

PASSED and EFFECTIVE ON this Seventh (7th) day of February, 2024, by ______ (____) of ______ (____) Councilors present and voting in the affirmative.

Justin B. Rock, Mayor

David Glabe, Mayor Pro Tem

Corrine Dutto, Councilor

Nicole Howard, Councilor

Molly King, Councilor

Mary Ann Miesner, Councilor

Denise Wheeler, Councilor

ATTEST:

Stacey M. Stockhoff City Recorder

CITY of LA GRANDE

COUNCIL ACTION FORM

Council Meeting Date: February 7, 2024

PRESENTER: **Robert Strope, City Manager**

COUNCIL ACTION: CONSIDER ADOPTING RETREAT SUMMARY AND CITY/DISTRICT MANAGER'S TOP PRIORITIES FOR FISCAL YEAR 2024-2025

- 1. MAYOR: Request Staff Report.
- 2. MAYOR: Invite Public Comments.
- Invite Council Discussion. 3. <u>MAYOR</u>:
- 4. <u>MAYOR</u>: Entertain Motion:

Suggested Motion: I move that the City/District Manager's Top Priorities for Fiscal Year 2024-2025, as discussed during the Annual Council Retreat on January 22, 2024, and outlined on the attached City Council Retreat Summary, be adopted as presented.

- Invite Additional Council Discussion. 5. <u>MAYOR</u>:
- 6. <u>MAYOR</u>: Ask for the Vote.

EXPLANATION: The City of La Grande City Council, City Manager, and Department Directors participated in the Council's Annual Goal Setting Retreat on Monday, January 22, 2024. During this Session, goals and priorities for Fiscal Year 2024-2025, were identified and discussed in preparation for developing the proposed Budget for the next Fiscal Year. Those goals and priorities are included in the attached summary of the Council Retreat 2024 and serves as direction and guidance from the City Council. Additionally, the City Council establishes the City/District Manager's Top Priorities for Fiscal Year 2024-2025, also attached.

The Urban Renewal Agency will also adopt the same top priorities and approve the City and Urban Renewal Economic Development summary at their Regular Meeting.

The City Manager recommends that the Council adopt the Summary and Goals/Top Priorities for Fiscal Year 2024-2025, as presented.

Reviewed By: (Initial) () 2

City Manager	
City Recorder	
Aquatics Division	
Building Department	
ED Department	
Finance	
Fire Department	

Human Resources Dept	
Library	
Parks Department	
Planning Department	
Police Department	
Public Works Department	

<u>00</u>	UNC	IL AC	TION	(Office	Use	Only

Motion Passed	
Motion Failed;	
Action Tabled:	
Vote:	

Resolution Passed	
Effective Date:	

Ordinance Adopte	d
First Reading:	
Second Reading:	_
Effective Date:	

City Council Draft Retreat Topics Summary and Priorities January 22, 2024

Text in Red reflects the discussion

Vision Statement: The City of La Grande is the economic, educational, recreational, and cultural hub for eastern Oregon, with a family oriented, small-town character. (City's current Vision Statement with the goals NOT specifically related to Economic Development highlighted below)

Blue italics type is information regarding the issue. Green italics highlight actions Staff intends to take or indicates the item is informational only and no guidance is requested. Black italics are requests for Council guidance.

Goals to support our vision:

 capitalize on our existing strengths while seeking new opportunities. G2 Take full advantage of the benefits of our thriving educational community, anchored by Eastern Oregon University. G3 Promote the natural beauty and resources of the Grande Ronde Valley, which provide recreational opportunities and quality of life benefits that complement our economic development objectives. G4 Showcase La Grande as a culturally-rich city with a strong sense of identity, pride, and environmental awareness that preserves our heritage. G5 Foster a family-oriented community with high quality amenities, including excellent parks, safe 		
 G2 Take full advantage of the benefits of our thriving educational community, anchored by Eastern Oregon University. G3 Promote the natural beauty and resources of the Grande Ronde Valley, which provide recreational opportunities and quality of life benefits that complement our economic development objectives. G4 Showcase La Grande as a culturally-rich city with a strong sense of identity, pride, and environmental awareness that preserves our heritage. G5 Foster a family-oriented community with high quality amenities, including excellent parks, safe 	G1	Enhance and grow our diverse economy through innovation, partnerships, and relationships, to
 Oregon University. G3 Promote the natural beauty and resources of the Grande Ronde Valley, which provide recreational opportunities and quality of life benefits that complement our economic development objectives. G4 Showcase La Grande as a culturally-rich city with a strong sense of identity, pride, and environmental awareness that preserves our heritage. G5 Foster a family-oriented community with high quality amenities, including excellent parks, safe 		capitalize on our existing strengths while seeking new opportunities.
 G3 Promote the natural beauty and resources of the Grande Ronde Valley, which provide recreational opportunities and quality of life benefits that complement our economic development objectives. G4 Showcase La Grande as a culturally-rich city with a strong sense of identity, pride, and environmental awareness that preserves our heritage. G5 Foster a family-oriented community with high quality amenities, including excellent parks, safe 	G2	Take full advantage of the benefits of our thriving educational community, anchored by Eastern
 recreational opportunities and quality of life benefits that complement our economic development objectives. G4 Showcase La Grande as a culturally-rich city with a strong sense of identity, pride, and environmental awareness that preserves our heritage. G5 Foster a family-oriented community with high quality amenities, including excellent parks, safe 		Oregon University.
development objectives.G4Showcase La Grande as a culturally-rich city with a strong sense of identity, pride, and environmental awareness that preserves our heritage.G5Foster a family-oriented community with high quality amenities, including excellent parks, safe	G3	Promote the natural beauty and resources of the Grande Ronde Valley, which provide
 G4 Showcase La Grande as a culturally-rich city with a strong sense of identity, pride, and environmental awareness that preserves our heritage. G5 Foster a family-oriented community with high quality amenities, including excellent parks, safe 		recreational opportunities and quality of life benefits that complement our economic
 environmental awareness that preserves our heritage. G5 Foster a family-oriented community with high quality amenities, including excellent parks, safe 		development objectives.
G5 Foster a family-oriented community with high quality amenities, including excellent parks, safe	G4	Showcase La Grande as a culturally-rich city with a strong sense of identity, pride, and
		environmental awareness that preserves our heritage.
	G5	Foster a family-oriented community with high quality amenities, including excellent parks, safe
neighborhoods, and outstanding schools.		neighborhoods, and outstanding schools.
G6 Champion public involvement and civic leadership that values economic, ecological, and social	G6	Champion public involvement and civic leadership that values economic, ecological, and social
stewardship, while maintaining our small-town character.		stewardship, while maintaining our small-town character.

1. Budget Related Issues/Fiscal Management

a. General Fund

The intent of this item is to identify the baseline budget priorities for the i. year and to determine if there are any significant shifts in direction from the City Council. Typically, the City will continue to provide the same core services and programs as in prior years. Using the 2023-2024 Adopted Budget to illustrate, and excluding ALL capital expenditures and ARPA funding/expenditures, the City's General Fund budgeted expenditures exceed budgeted revenues by around \$1.023 million. With capital included, that deficit grows to around \$1.622 million. We purposefully continue to budget to spend more than the projected revenues because we currently have sufficient cash on hand to maintain services and make needed capital improvements. Based on the five-year projections in c. below, the City does not have sufficient funding to support permanent/long-term funding increases without modifications. Therefore, if the City Council wants to consider increasing staff or services in certain areas, such as those in d. iii below, we would need to know the Council's specific priority guidance regarding what areas would see reduced staffing or program funding to allow for the desired increases.

b. Validate continuation current services and programs at a minimum.

- *i.* In recent years the City's approach has been to maintain staffing levels, programs, and functions using a balanced approach with increases to staffing levels limited based on the fiscal resources.
 - 1. Does the City Council want to continue this approach or make any changes?
 - 2. Does the City Council want to continue the practice of conservative capital investments/maintenance using existing fund balance in General Fund to avoid reductions?

The City Council was in support of continuing the above philosophies.

c. General Fund Five-Year Projections

- *i.* The City Council recently held a Work Session and reviewed a five-year projection for the City's General Fund which shows at the end of that period, the City's cash balance will fall to around \$1.7 million, which is within the current requirement to meet obligations until property taxes are received each fall.
 - 1. The City Council indicated during this Work Session a desire to receive additional information on potential revenue enhancements which could help avoid service reductions in the future. Staff will be providing information on topics such as special districting and service fees in the coming year to the Council. The goal is to help address the projected erosion of General Fund cash on hand.

i. Does the City Council have any additional guidance regarding this topic?

The City Council did not provide any additional guidance. When asked about the updated General Fund ending cash on hand, the Finance Director indicated the audited financials include approximately \$7.4 million, excluding ARPA funds.

d. Staffing

i. Recruitment, Retention, and Succession Planning

The City continues to have challenges with recruitment, and to a lesser degree, retention for certain positions. The significant changes made to the salary structures for all employees this fiscal year were in part an effort to address the disparities between La Grande and other cities from a market perspective. Ideally this will have a positive impact on recruitment and retention. Unfortunately, the Equal Pay Act eliminated the ability to provide recruitment incentives such as the one we had in place for lateral hire of police officers. Staffing, including succession planning, remains a top priority.

ii. Fiscal Impact

1. Excluding the American Rescue Plan Act (ARPA) funding, County Hotel/Motel Tax passthrough, Opioid Settlement funds, and the transfers to the Street Reserve Fund and General Reserve Fund in the currently adopted City General Fund Budget, labor costs total \$9,672,608, and represent 72% of the total expenses.

- 2. There have been increased workloads in most if not all departments. We have made incremental staffing increases within our resources in recent years. In the current fiscal year, we did increase Fire Department staffing by three Full-Time employees.
- 3. We continuously evaluate the needs and will request changes based on our ability to sustain the ongoing costs in conjunction with the annual budget process.
- 4. Any potential increases in staffing levels will have to be evaluated in conjunction with the budget implications of the aforementioned impacts of collective bargaining and implementation of the Pay Equity Act.

iii. Department Director Staffing Requests

- 1. Library
 - *i.* The Library Director would like to move the two current half-time employees to full-time. Doing so would enable the Library to increase open hours by two hours on two evenings per week and increase open hours on Saturday by two hours. This would also provide increased safety for the staff.

2. Parks and Recreation

The Parks and Recreation Director would like to add one full-time maintenance position split between Parks and Aquatics to help maintain the facilities. Current staffing is not sufficient to meet the needs. There would be some savings by not needing to contract out cleaning and maintenance services.

3. Police

i.

ii.

i.

The Police Chief would like to add two additional full-time dispatchers. Doing so would enable moving from 10-hour to 12-hour shifts. The change would also require creating an additional supervisory position, which would be a promotion for a current employee, not a third position.

The Chief would also like to add an additional full-time police officer to do drug investigations and enforcement.

i. Does the City Council have any specific guidance regarding staffing levels?

The City Council expressed a desire to be conservative regarding adding any additional staffing based on the five-year projections. While there was discussion regarding the need for some of the positions above, the Council did not reach consensus regarding any of the positions. The Directors will include the positions in their Requested Budgets and ultimately the final decisions will be made in conjunction with the adoption of the FY 2024-2025 Budget.

e. Infrastructure/Capital Expenditure Related

i. Police Department Building

1. The City Council approved funding for a consultant to review the Police Department's facility needs and identify potential funding mechanisms to meet those needs. The consultant hired by the City will be presenting their report to the City Council at an upcoming Work Session. The City Council will be asked for guidance at that time.

The City Council briefly discussed the project and inquired whether or not a joint facility in cooperation with Union County was still under consideration. At this juncture all options are on the table and the County's study did not include the 911 Dispatch Center nor the La Grande Police Department. The study the City is undertaking includes a 20year needs outlook and identifies the City's requirements in a facility to meet those needs.

- *ii.* Street Infrastructure
 - 1. In 2022, the PTSSMAC presented recommendations to the City Council regarding additional funding for streets, including imposing a local gas tax. No timeframe was identified to begin the process to place a gas tax on the ballot. It may be time to begin work on an effort to place the issue before the voters. Given the amount of time required to adequately educate the community forming a working group this spring may be advisable. Placing it on the November ballot would not be recommended.
 - *i.* What is the Council's guidance regarding forming a working group?

Concerns were raised regarding the impacts of a tax or the willingness of voters to agree to the tax. The issue would not be placed on the ballot this November. Consensus of the City Council is to form the working group to identify how much the tax should be, the dollars it would generate, what percentage of the tax would likely be paid by travelers as opposed to City residents, and potential uses for the tax which would be part of an educational campaign when the measure is put before the voters. The City Council would have the final say on when a ballot measure should be considered as well as the specifics of any measure.

2. Housing

a. The City has adopted a Housing Production Strategy and provided Staff direction regarding implementation. This will continue to be a top priority and will be revisited on an ongoing basis.

i. Does the Council have any addition guidance regarding this topic? *The City Council did not have any additional guidance for the Staff.*

3. System Development Charges (SDC)

i. The City Council awarded the contract for evaluating System Development Charges for Water, Sanitary Sewer, Storm Sewer, and Transportation. There will be a Work Session with the consultant upon the completion of their work and the City Council will be asked for guidance at that time.

4. Partnerships

a. Eastern Oregon University

i. The City and Eastern Oregon University engage in a variety of ways including but not limited to economic development and Parks and Recreation programming and facilities. With the new President, it may be beneficial to request a Work Session with the City Council and the new President to discuss the relationship and how the partnership can be enhanced.

1. What is the Council's guidance regarding such a Work Session? The Council briefly discussed some of the current ways the City works with EOU. The City Council reached consensus on requesting a Work Session with the new President of Eastern Oregon University.

5. Service/Program Related/Other

a. Riverside Playground Replacement

i. The playground equipment needs to be replaced. Staff is moving forward to identify funding sources. This is a multi-year project. Given the new playground proposed has great potential to be a regional draw, an option the City could consider is allocating some Transient Lodging Tax revenues to the effort. Currently the Union County Chamber of Commerce has a significant fund balance which exceeds \$200,000, all of which was funded by the City and County. Using the pro-rata allocation, over \$100,000 of those funds came from the City of La Grande. The City could elect to reduce the amount of funds that would be provided to the Chamber in FY 2024-2025 by \$75,000, with the Chamber using cash on hand to offset the reduction without impacting programs or operations. The \$75,000 which would otherwise have gone to the Chamber could then be used towards the playground replacement.

1. What is the Council's guidance regarding the use of these Transient Lodging Tax dollars for this purpose?

The City Council briefly discussed the project and the Parks and Recreation Director touched on the fact that the working group believes the new playground will be a destination attraction. Given the expected life of the improvements would meet the criteria for the use of Transient Lodging Tax revenues, the Council supported the concept. The City Manager will discuss the concept with the new Chamber Director and when the annual program of work and proposed budget for Tourism Promotion is presented to the City Council, the Chamber will have an opportunity to provide feedback to the City Council. The approval of the annual program of work and requested budget must be approved by both the City and County, and ultimately the funding must be included in the Adopted Budget of the City.

b. Electric Vehicles

i. Should the City pursue funding a feasibility and cost/benefit analysis of transitioning portions of the existing fleet to electric vehicles? The study would be limited to those vehicles which could be replaced without adversely impacting the operational capacity of the fleet. Considerations

would include replacement cost, maintenance, fuel savings, infrastructure (charging stations) and timing.

1. What is the Council's guidance regarding budgeting to conduct an analysis?

The discussion included whether or not La Grande has ability to maintain electric vehicles and concerns were raised about the viability of this type of vehicle in this climate. The project would evaluate these factors, along with saving in fuel costs that could be realized by converting a portion of the fleet to EVs. It was suggested that doing the analysis would provide factual information specific to the City of La Grande rather than opinions. Later in the Retreat there was a question of whether or not hybrid vehicles would be considered and it was pointed out the fleet currently includes hybrids. The City Council did not reach consensus on conducting the study at this time but was open to continuing the discussion in the future.

c. Animal issues

- **i.** There have been concerns raised regarding feral cats and what can be done to deal with the situation in La Grande. Additional concerns have been raised regarding at large dogs and dog bites. Union County is the jurisdiction responsible for animal control. It may be beneficial to request a presentation from Union County regarding the County's Animal Control program, ordinance and enforcement.
 - 1. What is the Council's guidance regarding requesting such a presentation?

The City Council briefly touched on this topic, recognizing Union County is responsible for animal control and reached consensus on requesting a Work Session with the County regarding their program.

d. Bike/Pedestrian Friendly Community

- *i.* How can we be more friendly to cyclists and pedestrians and increase safety?
 - 1. Would it be feasible to create a "loop" around town that is dedicated to cyclists, perhaps even separated from the road by a curb? A potential could be up 2nd to C, C/Gekeler to 12th or 20th, then over to Jefferson, then Jefferson to 2nd.
 - 2. Walking/bike paths connecting City Parks?
 - 3. Better defined bike parking in the downtown area with more functional bike racks (current ones are really not very functional and not well used)
- *ii.* The City Council adopted a Transportation System Plan in 2007. Any projects should be consistent with the adopted plan. Staff recommends a Work Session to review the current plan in conjunction with the suggests above before taking any action.

i. What is the Council's guidance regarding this topic? The City Council discussed the lack of dedicated bike lanes and the fact that the City could benefit from enhancing the infrastructure. The Council supported having a Work Session to review the current Transportation System Plan.

e. Outdoor Ice Skating Rink

- i. Should the City consider creating an outdoor ice skating rink?
 - 1. The currently adopted Parks Master Plan does not include creating an outdoor ice skating rink as part of the near-term priorities and therefore Staff does not recommend pursuing this idea as it would be contrary to the intent of the master planning process and would necessitate a revision to the current plan.

The City Council briefly discussed the topic but did not direct the Staff to take any action on this item.

f. Under Levy <u>City Council perspective</u>

- *i.* Validate continuation of Urban Renewal Agency (URA) Under Levy.
 - 1. The decision to Under Levy is an annual decision and impacts other taxing jurisdictions. We are required to provide notice of the intent to Under Levy to the other jurisdictions, which we typically do immediately following the February Council Meeting.
 - 2. The current intent is to Under Levy to provide additional tax revenues to the City's General Fund to help address the shortfall between current revenues and expenses mentioned above without reducing key economic development efforts/Urban Renewal program funding.
 - 3. The General Fund Five-Year Projection included an assumption that a projected \$375,000 of Under Levy funding would be retained in the General Fund to help offset expenses. In FY 2022-2023 the City transferred the full amount of the URA Under Levy to the Street Reserve Fund but in FY 2023-2024 those funds remained in the General Fund.

i. What is the Council's guidance regarding an Under Levy? The City Manager reminded the Council that this topic would be covered at the Joint City Council/Urban Renewal Agency (URA) Retreat from the URA perspective on January 23rd. The current philosophy guiding the amount of the Under Levy is for the URA to first fund debt service and all core economic development programs, including the grant programs such as Call for Projects to identify the required tax revenues. Any

surplus property tax revenues would then be returned to the other taxing jurisdictions, including the City's General Fund, in the form of an Under Levy. The City Council as a whole was supportive of continuing this philosophy.

6. Informational Items—No Guidance Requested

a. Eastside Housing Water and Sewer Infrastructure Project

i. The City Council supported moving forward with the design work for the Eastside Housing Water and Sewer Infrastructure Project which would construct the primary water and sewer distribution lines along the border of a future proposed housing project that could add over 200 new residential housing lots. The project was identified to the League of Oregon Cities as part of a request for projects to facilitate housing projects. It may also be a viable project for grant funding.

b. Annexation

i. The City Council completed the first of three phases to annex properties eligible to be annexed, adding 25 properties to the City. Additional phases are being pursued to add islands which can be annexed without an election planned for July and December action by the Council.

c. Commercial Land Needs Analysis and Comprehensive Plan Goal 9 Update/Goal 14 UGB Expansion

i. The City is just completing the Commercial Land Needs Analysis and Comprehensive Plan Goal 9 Update to potentially increase our inventory to allow for new development. The City Council will see this item on the February agenda. The next step of this project is a Goal 14 Urban Growth Boundary Expansion. The Planning Division was successful with an application for a DLCD Technical Assistance Grant to help fund this effort. This project is scheduled to occur over two (2) fiscal years, beginning in January, 2024 and concluding by May 2025.

This is also on the Eco Devo/URA Retreat topic list.

d. City Council election revisions.

i. The City Council reached consensus on requesting voter approval to change the City's Charter this November. The current system of candidates filing for individual positions, which are not tied to geographic areas in the City and is non-partisan, creates a potential for a candidate running for one position be elected with fewer votes than a second candidate who was running opposed for another position. The intent is for the non-Mayoral positions to change to a system where the candidates with the most votes are elected to the vacant positions. For example, if there are three open positions, candidates would file to be on the City Council and the three candidates with the most votes would be on the Council. There would not be a primary for the non-Mayoral positions, all candidates would be on the November ballot. The Council did not want to consider any other substantive changes.

This is informational only—no guidance requested. There will be required City Council action to place the question on the ballot.

e. Codification

i. The City is waiting for the completed City Code and draft Ordinance for adoption. Once completed, the new Code will then be hosted on the City's website and will be a much more user friendly tool for Staff and the public.

f. Fire Department Outreach

i. The Fire Department plans to implement a business occupancy inspection program and increase public education efforts such as getting back in the schools, wildland education, etc.

g. Promotion of Local Recreational Opportunities

i. City Parks and Recreation provides local promotion of the City's facilities and programs, and facilities such as Morgan Lake are included in promotion efforts as part of the Chamber's Tourism Promotion efforts. With the hiring of a new Chamber Director, it may be prudent to set up a meeting with the new Director to visit with City staff regarding the City's assets and how they are promoted.

h. ARPA Funding for Streets

i. The City Council voted to use all but \$250,000 of the American Rescue Plan Act (ARPA) funding for street projects which were then identified and approved as a separate City Council action. The remaining \$250,000 was designated for the Union County Fairgrounds as gap funding. The City Manager, based on City Council guidance, included \$119,231 of unallocated TRT funds in the 2023-2024 Adopted Budget, and therefore \$119,231 of ARPA funds are now designated for use on street projects per the Resolution passed by the Council. The City Council will be asked to waive up to \$130,769 of the water and sewer connection fees for a total of at least \$250,000 in financial support.

FEMA Maps and Land Use Code Amendments

i. There have been a number of requests for additional data and modeling from FEMA and Anderson and Perry is finalizing the last response. We believe the City should be able to adopt the new maps in FY 2025-2026.

j. Tourism Promotion

The agreement with the Chamber runs through 2026.

k. La Grande Main Street Downtown

i. The Agreement with LGMSD runs through June, 2025. Under the agreement they are required to maintain the Performing Main Street level status as well as raise a minimum of \$25,000 each fiscal year.

- I. National Pollutant Discharge Elimination System (NPDES) re-permitting process
 - *i.* The City will be working with DEQ on the re-permitting process. This will likely result in increased costs that will be addressed as part of the annual budget approval process for the Sewer Fund once the specifics are identified.
- m. City Emergency Operation Planning
 - *i.* The City Council approved moving forward to update the City's current Emergency Operation Plan, however; we have not moved forward given other priorities. With the completion of the Natural Hazard Mitigation Plan, timing is ideal to move forward with a more specific Community Forest Emergency Management Plan, either as part of the Emergency Operation Plan or as a stand-alone project. Under the same umbrella, we are continuing efforts to design, fund, and construct the Morgan Lake Dam Diversion. These remain important tasks and will be pursued in the coming months.

7. Updated List of Future City Council Work Session Topics:

- Police Department Facilities Report (February 2024)
- System Development Charges Consultant Report
- Revenue Enhancements Discussion
- Gas Tax discussion
- > ATV/UTV on City Streets discussion
- Greenway Discussion with County/Island City
- *City Charter Amendment*
- Foreclosure Ordinance
- Goal 14 Update
- Union County Animal Control
- EOU President
 - Transportation System Plan Review

City/District Manager's Top Priorities

Fiscal Year 2024-2025

(To be Considered by the City Council on February 7, 2024)

The City Council reached consensus on retaining the current priorities with the exception of moving Fiscal Management to the top of the list.

Fiscal Management

• Continue to manage the City's finances within limited resources to provide highest possible level of service to the City of La Grande.

Street and Road Infrastructure

• Act on the recommendations of the Parking Traffic Safety Street Maintenance Advisory Commission (PTSSMAC) to address the condition of the infrastructure including potential funding options.

➢ Housing

• Continue to Implement the Comprehensive Housing Production Strategy (HPS) as adopted by the City Council.

Economic Development

• Continue to implement the Urban Renewal Plan and economic development strategy as approved by the City Council/Urban Renewal Agency.

> Staffing

• Continue to take necessary actions to address critical staffing issues including, but not limited to, hard to fill positions and succession planning for key positions.

General Fund Capital Improvements

o Identity funding sources and strategy to address major capital needs.

Emergency Management Planning

- In concert with Union County and other agencies, take actions to assure La Grande is prepared in the event of an emergency, including but not limited to major incidents, flooding, wildfire, or other natural disaster.
 - Update the City's Emergency Operations Plan

> FEMA Maps and Land Use Code Amendments

- Take all required actions regarding the FEMA Floodplain Map update submitted, including but not limited to responding to any requirements as needed throughout the process.
- Complete the revisions and adoption of the City's Land Use Codes as necessary.

CITY of LA GRANDE

COUNCIL ACTION FORM

Council Meeting Date: February 7, 2024

PRESENTER: Justin B. Rock, Mayor

<u>COUNCIL ACTION</u>: CONSIDER APPOINTING CITIZENS TO THE ARTS COMMISSION, LIBRARY COMMISSION AND PARKS AND RECREATION COMMISSION

Suggested Motion 1

- 1. <u>MAYOR</u>: Explain Vacancy.
- 2. <u>MAYOR</u>: Entertain Motion:

Suggested Motion: I move that **<u>Caitlin Burke</u>** be appointed to the **Arts Commission**, for a three-year term, which will expire December 31, 2026.

- 3. <u>MAYOR</u>: Invite Council Discussion.
- 4. <u>MAYOR</u>: Ask for the Vote.

Suggested Motion 2

- 1. <u>MAYOR</u>: Explain Vacancy.
- 2. <u>MAYOR</u>: Entertain Motion:

Suggested Motion: I move that **Susan Dennis** be appointed to the **Library Advisory Commission**, for a four-year term, which will expire December 31, 2027.

- 3. <u>MAYOR</u>: Invite Council Discussion.
- 4. <u>MAYOR</u>: Ask for the Vote.

Suggested Motion 3

- 1. <u>MAYOR</u>: Explain Vacancy.
- 2. <u>MAYOR</u>: Entertain Motion:

<u>Suggested Motion</u>: I move that <u>Steven Antell</u> and <u>John</u> <u>Briney</u> be appointed to the **Parks and Recreation Advisory Commission,** each for a three-year term, which will expire December 31, 2026.

- 3. <u>MAYOR</u>: Invite Council Discussion.
- 4. <u>MAYOR</u>: Ask for the Vote.

EXPLANATION: The purpose of the **Arts Commission** is to encourage greater opportunities for and recognition of the arts in the La Grande area; provide coordination of events to showcase the abilities of area artists; provide development and promotion of the arts as a factor in the economic life of the community; pursue funding sources, projects and programs, including opportunities for children; and provide liaison and representation to the Eastern Oregon Regional Arts Council.

The seven-member Arts Commission currently has one vacancy. This vacancy is the result of expiration of terms. This vacancy is for the remainder of a three-year term, which expires on December 31, 2026.

Ms. Burke has not previously served on any Commissions or Committees.

Other members of the Commission and the expiration of their terms are as follows: Nicholas Avila, 2026; Rikki Jo Hickey, 2024; Cory Peeke, 2024; Taylor Scroggins, 2026; Evie Stacey, 2025; and Karen Mathson, 2025. All terms expire on December 31, of the year indicated.

The appointment of **Ms. Burke** would result in a full Commission.

Chapter 357 of Oregon Revised Statues requires that a public library be governed by a Library Advisory Commission consisting of not less than five (5) members, serving for four (4)-year terms. The **Library Advisory Commission** is charged to serve as advocates of the F. Maxine and Thomas W. Cook Memorial Library and its services and programs. Commissioners also review the Library Budget and consult with, advise and make recommendations to the Library Director, City Manager, and City Council.

The five-member Library Advisory Commission currently has two vacancies. One vacancy is the result of expiration of terms, and one vacancy is the result of a resignation. One vacancy is for the remainder of a four-year term, which expires on December 31, 2027; and one vacancy is for the remainder of a four-year term, which expires on December 31, 2024.

Ms. Dennis has not previously served on any Commissions or Committees.

Current members of the Library Advisory Commission and the expiration of their terms are: Barbara Minge, 2024; Meredee Lloyd, 2027; and Ryan Zastrow, 2027. All terms expire on December 31, of the year indicated.

The appointment of **Ms. Dennis** would result in one vacancy on this Commission, for which Staff would continue to advertise.

The seven-member **Parks and Recreation Advisory Commission** meets monthly and recommends policy changes to the City Council regarding fees for parks, recreation and aquatic programs.

This Commission currently has three vacancies, all due to expiration of terms. The three vacancies are for threeyear terms each, which expire on December 31, 2026.

Mr. Antell has been serving on this Commission and has applied for reappointment.

Mr. Briney has been serving on this Commission and has applied for reappointment.

Other members of the Commission and the expiration of their terms are as follows: Darren Dutto, 2024; Robert Mills, 2024; Meg Hawks, 2025; and David Moyal, 2025. All terms expire on December 31, of the year indicated.

The appointment of **Mr. Antell** and **Mr. Briney** would result in one vacancy on this Commission, for which Staff would continue to advertise.

Reviewed By: (Initial)		COUNCIL ACTION Office Use Only)
City Manager	Human Resources Dept	
City Recorder	 Library	 Motion Passed
Aquatics Division	 Parks Department	 Motion Failed;
Building Department	 Planning Department	 Action Tabled:
ED Department	 Police Department	 Vote:
Finance	 Public Works Department	
Fire Department	 •	 Resolution Passed #

Effective Date:
Ordinance Adopted #
First Reading:
Second Reading:
Effective Date:

CITY of LA GRANDE Application for Boards, Advisory Commissions and Committees

Name:	Caitlin Burke					
Street Address:			Mailing Address:		i been on ege	n in Physiciae
	La Grande OF	R, 97850	teganioud to tegilydda	_a Grande	OR, 97850	DARU, QL
Preferred Phone 1	Number:		- Alternate Numb	er:	clocine •1 or th	nola segui
Email Address:		· · · ·	-	R)reamenal a		ent L
City of La Grande	Resident?	Yes 🗌 No	City	Employee?	Yes	No No
Have you previou	sly served on any	y of the City's Boards/A	dvisory Commissio	ns/Committee	es? 🗌 Yes	No No
If yes, which one(s) a Applications will be re	and when? etained for 90 days, af	ter which you will need to co	mplete a new application	for consideratio	n to fill a vacan	cy.
		ferences by putting a numb I, etc.,—you may serve on			you would like	to serve~~1
On how many Com	missions, other tha	n the Budget Committee,	do you wish to serve?	One	🗌 Two	
Air Quality		Building Board of	Parking, Traffic Safety, and	5	Parks ar Recreation	
Arts		Appeals Community	Street		Neclean	
Budget Com	nittee	Landscape and Forestry	Maintenance			

The following Advisory Commissions have specific requirements and expectations. Please initial on the line in front of the Advisory Commission for which you are applying to indicate that you meet and agree to these requirements and expectations.

Landmarks Members appointed to the Landmarks Advisory Commission shall have a demonstrated interest, competence, or knowledge of historic preservation. At least three (3) members should be professionals from the disciplines of history, archaeology, planning, law, architecture or architectural history. An individual appointed to the Landmarks Advisory Commission shall be resident of the City or a property owner within the Historic District of the City of La Grande, Oregon; except that two (2) such members may be residents of Union County.

Library Chapter 357 of Oregon Revised Statutes requires that a public library be governed by a Library Advisory Commission. Commission members shall be individuals who are actively interested in Library services and programs, and in all instances, serve as advocates for the Cook Memorial Library, its services and programs. The five (5) Commissioners shall serve four-year (4-year) terms.

<u>Planning</u> Members of the Planning Commission are required to complete an annual Statement of Economic Interest, to be submitted to the Oregon Government Ethics Commission. ORS 227.020 provides the authority for the creation of a Planning Commission. The Commission renders final decisions in connection with certain land use procedures, unless appealed to the City Council. All five (5) members of the Commission shall reside within the Urban Growth Boundary, but only one (1) may reside outside the City limits. A member of the Planning Commission may serve no more than two (2) consecutive terms, but may again be considered for appointment after one (1) year of nonparticipation on the Commission.

<u>Union County Tourism Advisory Committee</u> City appointed members to this Advisory Committee shall be either the owner or manager of a large lodging property in La Grande, or the owner or manager of a La Grande retail business or restaurant.

<u>Urban Renewal Advisory Commission (URAC)</u> An individual appointed to the Urban Renewal Advisory Commission shall be actively interested in curing and preventing conditions of blight and improving the physical, economic and social conditions within the Urban Renewal District. Members shall be residents of La Grande; or the owner of real property or a business located in the Urban Renewal District; or an elected official or highest appointed official of a taxing jurisdiction impacted by Urban Renewal. Additionally, two Commissioners must own or manage a business (though it does not need to be located in the Urban Renewal District)

For URAC ONLY: Do you: Own a property(ies) or business(es) in the Yes No	La Grande Urban Renewal District?
If yes: Name of business:	Address:
Do you: Own or manage a business(es)?	
If yes: Name of business:	Address:
Are you an elected official or highest appointed official of a taxing jurisc	liction impacted by Urban Renewal?
If yes: Name of Jurisdiction:	Position:
Please indicate why you are volunteering and what makes you a goo	od candidate to serve. Please include any special

training, experience, education, and/or qualifications you may have that are unique or specific to the Advisory Commission/Committee for which you are applying. (Please attach no more than one additional typewritten page).

As a long time member of the Arts Community here in La Grande, I would love the chance to help foster the continued growth of the arts here in the Grande Ronde Valley. I am a graduate of EOU with a Batchelor of Theatre Arts with a minor in Music, which has given me a good working relationship with the arts focused professors currently working at the University. As the Event Coordinator at Side A Brewing, I have had the chance to bring free live music to Downtown La Grande for the last four summers and have seen first hand how much our community loves and craves art in their everyday lives. As a member of the LG Shakespeare Company, I have worked to bring "found space" theatre to Downtown La Grande as well as to the City of Elgin and EOU.

PLEASE RETURN YOUR COMPLETED APPLICATION TO: Keri Quinn, Assistant to the City Manager, or Stacey Stockhoff, City Recorder; 1000 Adams Avenue/P. O. Box 670; FAX (541) 963-3333

Ар	plication for	CITY of LA Boards, Advisory		nd Comm	ittees	
Name: Street Addrsss:	<u>Susan</u> T La Grance		_ Malling Address:	same		
Preferred Phone N Email Address:		<u>L</u> L	Alternate Numb /	9ľ:		ا مک ^ا
City of La Grande	Resident?	ZYes 🗆 No	City	Employee?	Yes No	
Have you previous	ly served on an	y of the City's Boards/A	dvisory Commission	s/Committee	987 🗍 Yes 🗹 No	
lf yes, which one(s) an Applications will be ret	1d when? sined for 60 days, a	ter which you will need to co	mplote a new application :	fer consideratio	n to fill a vacancy.	
<u>Applying for</u> : Please for your first choice,	indicate your pre 2 for your second	lenences by putting a numl 1, etc.,—you may esrve on	ber in the box next to the two (2) <u>give</u> the Budge	sse on which y It Committee.	ou would like to serve-	ı٩
On how many Comm	l es lans, other the	n the Budget Committee,	do you wish to serve?	🔲 One	Two	
Air Quality		Building Board of	Parking, Traffic)	Parks and	
Arts		Appeals Community	Salety, and Street		Recreation	
Budget Comm	ittee	Landscape and Ferestry	Maintenance			

The following Advisory Commissions have specific requirements and expectations. Please initial on the line in front of the Advisory Commission for which you are applying to indicate that you meet and agree to these requirements and expectations.

Landmarks Members appointed to the Landmarks Advisory Commission shall have a demonstrated Interest, competence, or knowledge of historic preservation. At least three (3) members should be professionals from the disciplines of history, archaeology, planning, law, architecture or architectural history. An individual appointed to the Landmarks Advisory Commission shall be resident of the City or a property owner within the Historic District of the City of La Grande, Oregon; except that two (2) such members may be residents of Union County.

Library Chapter 357 of Oregon Revised Statutes requires that a public library be governed by a Library Advisory Commission. Commission members shall be individuals who are actively interested in Library services and programs, and in all instances, serve as advocates for the Cook Memorial Library, its services and programs. The five (6) Commissioners shall serve four-year (4-year) terms.

<u>Planning</u> Members of the Planning Commission are required to complete an annual Statement of Economic Interest, to be submitted to the Oregon Government Ethics Commission. ORS 227.020 provides the authority for the creation of a Planning Commission. The Commission renders final decisions in connection with certain land use procedures, unless appealed to the City Council. All five (5) members of the Commission shall reside within the Urban Growth Boundary, but only one (1) may reside outside the City limits. A member of the Planning Commission may serve no more than two (2) consecutive terms, but may again be considered for appointment after one (1) year of nonparticipation on the Commission.

<u>Union County Tourism Advisory Committee</u> City appointed members to this Advisory Committee shall be either the owner or manager of a large lodging property in La Granda, or the owner or manager of a La Granda retail business or restaurant.

2/3

Urban Renewal Advisory Commission (URAC) An In Commission shall be actively interested in curing and prevent economic and social conditions within the Urban Renewal Dis owner of real property or a business located in the Urban Renewal D of a taxing jurisdiction impacted by Urban Renewal. Additionally, (though it does not need to be located in the Urban Renewal District	trict. Members shall be residents of La Grande; or the District; or an elected official or highest appointed official two Commissioners must own or manage a business
For URAC ONLY: Do you: Own a property(ies) or business(es) in	the La Grande Urban Renewal District?
If yes: Name of business:	Address:
Do you: Own or manage a business(es)?	
If yes: Name of business;	Address:
Are you an elected official or highest appointed official of a taxing j	urisdiction impacted by Urban Renewal?
If yes: Name of Jurisdiction:	Position:
Please indicate why you are volunteering and what makes you a training, experience, education, and/or qualifications you may Commission/Committee for which you are applying. (Please attac	have that are unique or specific to the Advisory

3/3

Application for Boards, Advisory (Name: <u>Steven Antell</u>	
Street Address:	Mailing Address: Same
La Grande OR	
9 7850	
Preferred Phone Number:	Alternate Number:
Email Address:	
City of La Grande Resident?	City Employee? Yes 4No
Have you previously served on any of the City's Boards/Ad If yes, which one(s) and when? $Park \& Rec - Ias + I$ Applications will be retained for 90 days, after which you will need to con <u>Applying for</u> : Please indicate your preferences by putting a numb for your first choice, 2 for your second, etc.,—you may serve on the	279.2015 nplete a new application for consideration to fill a vacancy. er in the box next to those on which you would like to serve~~1
On how many Commissions, other than the Budget Committee, o	io you wish to serve? 🗌 One 🗌 Two
 Air Quality Air Quality Building Board of Appeals Arts Community Landscape and 	Parking, Traffic Safety, and Recreation Street Maintenance
Budget Committee Forestry The following Advisory Commissions have specific requir front of the Advisory Commission for which you are apply requirements and expectations.	ements and expectations. Please initial on the line in ing to indicate that you meet and agree to these

Landmarks Members appointed to the Landmarks Advisory Commission shall have a demonstrated interest, competence, or knowledge of historic preservation. At least three (3) members should be professionals from the disciplines of history, archaeology, planning, law, architecture or architectural history. An individual appointed to the Landmarks Advisory Commission shall be resident of the City or a property owner within the Historic District of the City of La Grande, Oregon; except that two (2) such members may be residents of Union County.

Library Chapter 357 of Oregon Revised Statutes requires that a public library be governed by a Library Advisory Commission. Commission members shall be individuals who are actively interested in Library services and programs, and in all instances, serve as advocates for the Cook Memorial Library, its services and programs. The five (5) Commissioners shall serve four-year (4-year) terms.

Planning Members of the Planning Commission are required to complete an annual Statement of Economic Interest, to be submitted to the Oregon Government Ethics Commission. ORS 227.020 provides the authority for the creation of a Planning Commission. The Commission renders final decisions in connection with certain land use procedures, unless appealed to the City Council. All five (5) members of the Commission shall reside within the Urban Growth Boundary, but only one (1) may reside outside the City limits. A member of the Planning Commission may serve no more than two (2) consecutive terms, but may again be considered for appointment after one (1) year of nonparticipation on the Commission.

<u>Union County Tourism Advisory Committee</u> City appointed members to this Advisory Committee shall be either the owner or manager of a large lodging property in La Grande, or the owner or manager of a La Grande retail business or restaurant. <u>Urban Renewal Advisory Commission (URAC)</u> An individual appointed to the Urban Renewal Advisory Commission shall be actively interested in curing and preventing conditions of blight and improving the physical, economic and social conditions within the Urban Renewal District. Members shall be residents of La Grande; or the owner of real property or a business located in the Urban Renewal District; or an elected official or highest appointed official of a taxing jurisdiction impacted by Urban Renewal. Additionally, two Commissioners must own or manage a business (though it does not need to be located in the Urban Renewal District)

For URAC ONLY: Do you: Own a property(ies) or business(es) in the Line of the Line Line of the Line of the Line Line Line of the	a Grande Urban Renewal District?
If yes: Name of business:	Address:
Do you: Own or manage a business(es)?	
If yes: Name of business:	Address:
Are you an elected official or highest appointed official of a taxing jurisdic Yes X No	ction impacted by Urban Renewal?
If yes: Name of Jurisdiction:	Position:

Please indicate why you are volunteering and what makes you a good candidate to serve. Please include any special training, experience, education, and/or qualifications you may have that are unique or specific to the Advisory Commission/Committee for which you are applying. (Please attach no more than one additional typewritten page).

12 + years previoùs PARKERec Member advocate for Rec & Park programs. raised 2 childrensin LG, porticpoted in Park (Ree Programs. Use Park & Rec Services Personally, use Park & Rec Services Personally, advocate for New Park & Rec Programs, besides existing Services

CITY of LA GRANDE Application for Boards, Advisory Commissions and Committees

Name:	John Briney	ne pagiment départing alama na ang nasili basa	nearta Manadala and Analan Nail naireo sali ei thinnai		on behavior more construction on the second or the behavior of the second of the second
Street Address:	La Grande, O	R 97850	_ Mailing Address:	nd and o National and a	Rough A dropp (of month or 1998 (1993) Former
		0A	Alternate Number:		
If yes which one(s)	usly served on any and when? Parks	Advisory Board - 202	dvisory Commissions/C		
Applying for: Plea	se indicate your pre	erences by putting a numb	per in the box next to those two (2) <u>plus</u> the Budget C	on which y	
On how many Con	nmissions, other tha	n the Budget Committee,	do you wish to serve? [One	🗌 Two
 Air Quality Arts Budget Com 	mittee	Building Board of Appeals Community Landscape and Forestry	Parking, Traffic Safety, and Street Maintenance		Parks and Recreation

The following Advisory Commissions have specific requirements and expectations. Please initial on the line in front of the Advisory Commission for which you are applying to indicate that you meet and agree to these requirements and expectations.

Landmarks Members appointed to the Landmarks Advisory Commission shall have a demonstrated interest, competence, or knowledge of historic preservation. At least three (3) members should be professionals from the disciplines of history, archaeology, planning, law, architecture or architectural history. An individual appointed to the Landmarks Advisory Commission shall be resident of the City or a property owner within the Historic District of the City of La Grande, Oregon; except that two (2) such members may be residents of Union County.

Library Chapter 357 of Oregon Revised Statutes requires that a public library be governed by a Library Advisory Commission. Commission members shall be individuals who are actively interested in Library services and programs, and in all instances, serve as advocates for the Cook Memorial Library, its services and programs. The five (5) Commissioners shall serve four-year (4-year) terms.

<u>Planning</u> Members of the Planning Commission are required to complete an annual Statement of Economic Interest, to be submitted to the Oregon Government Ethics Commission. ORS 227.020 provides the authority for the creation of a Planning Commission. The Commission renders final decisions in connection with certain land use procedures, unless appealed to the City Council. All five (5) members of the Commission shall reside within the Urban Growth Boundary, but only one (1) may reside outside the City limits. A member of the Planning Commission may serve no more than two (2) consecutive terms, but may again be considered for appointment after one (1) year of nonparticipation on the Commission.

<u>Union County Tourism Advisory Committee</u> City appointed members to this Advisory Committee shall be either the owner or manager of a large lodging property in La Grande, or the owner or manager of a La Grande retail business or restaurant.

<u>Urban Renewal Advisory Commission (URAC)</u> An individual appointed to the Urban Renewal Advisory Commission shall be actively interested in curing and preventing conditions of blight and improving the physical, economic and social conditions within the Urban Renewal District. Members shall be residents of La Grande; or the owner of real property or a business located in the Urban Renewal District; or an elected official or highest appointed official of a taxing jurisdiction impacted by Urban Renewal. Additionally, two Commissioners must own or manage a business (though it does not need to be located in the Urban Renewal District)

For URAC ONLY: Do you: Own a property(ies) or business(es) in the L Yes No	a Grande Urban Renewal District?
If yes: Name of business:	Address:
Do you: Own or manage a business(es)?	
If yes: Name of business:	Address:
Are you an elected official or highest appointed official of a taxing jurisdiction impacted by Urban Renewal?	
If yes: Name of Jurisdiction:	Position:

Please indicate why you are volunteering and what makes you a good candidate to serve. Please include any special 'training, experience, education, and/or qualifications you may have that are unique or specific to the Advisory Commission/Committee for which you are applying. (Please attach no more than one additional typewritten page).

